MINUTES





Strategic Planning Committee Meeting

Held at the

Civic Centre

511 Burwood Highway

Wantirna South

On

Monday 11 November 2019

The meeting commenced at 7:00 pm.

PRESENT:

Cr N Seymour (Chairperson) Tirhatuan Ward Cr P Lockwood Baird Ward Cr J Mortimore Chandler Ward Cr M Timmers-Leitch Collier Ward Dinsdale Ward Cr A Gill Dobson Ward Cr J Keogh Cr T Holland Friberg Ward Cr D Pearce Taylor Ward

Mr T Doyle Chief Executive Officer

Dr I Bell Director – Engineering & Infrastructure

Mr A Petherbridge Acting Director - City Development

Mr M Fromberg Director – Corporate Services

Ms J Chalkley Acting Director – Community Services

Mr P McQue Manager, Governance

Order of Business

1 Apologies And Requests For Leave Of Absence	4
2 Declarations Of Conflict Of Interest	4
3 Confirmation Of Minutes	4
4 Considering And Ordering Upon Officers' Reports	5
4.1 Public Toilets in Open Space	5
4.2 Lease of Suite 5006, Level 5, Office Building 6, Westfield Knox City	21
4.3 Updated Residential Design Guidelines Document	28
4.4 2019-20 Councillor Committee Appointments	65
5 Motions For Which Notice Has Previously Been Given	72
5.1 Notice of Motion 99	72
6 Supplementary Items	73
7 Urgent Business	73
7.1 Urgent Business	73
7.2 Call Up Items	73
8 Confidential Items	73

1	Analogies	and Rec	mests for	Leave o	of Absence
_	Apologica	and ne	lucsts ioi	LCavC	

Apologies were received from Councillor Cooper.

2 Declarations of Conflict of Interest

Nil.

3 Confirmation of Minutes

RESOLUTION

MOVED: Councillor Pearce SECONDED: Councillor Lockwood

Confirmation of Minutes of Strategic Planning Committee Meeting on Monday 14 October 2019

CARRIED

4 Considering and Ordering Upon Officers' Reports

4.1 Public Toilets in Open Space

SUMMARY: Coordinator - Open Space and Landscape Design (Andrea Szymanski) and Coordinator – Facilities, Brett Anderson

As Council continues to improve the amenity and consequent patronage of its public open spaces, it is apparent that the increased visitation requires access to additional public toilet facilities.

This report provides an overview of the current status of the Public Toilet Implementation Plan 2016, and recommends the implementation of a revised Priority Action List 2019.

RECOMMENDATION

That Council:

- 1. Endorse the proposed Public Toilet Implementation Priority List as noted in the report; and
- 2. Refer the design and delivery of the high priority sites, for consideration as part of the 2020/21 Capital Works Budget.

1. INTRODUCTION

Council approved the Public Toilet Management Policy in January 2016. This policy provided a framework to manage public toilets and aimed to ensure that they are available at all local centres and major neighbourhood parks.

In August 2017, Council adopted the Public Toilet Implementation Plan 2017-2022 (The Plan) which set out a five-year framework to guide the equitable delivery of Council owned and managed public toilets, across the municipality.

The Plan lists ten (10) Priority Actions in order of relative importance.

Priority Action #1 recommended a Program of Works for the installation and refurbishment of public toilet facilities.

Priority Action #2 was to review management agreements, where public toilets are co-located with sports pavilions, with a view to increasing opportunities to maximise access to public facilities.

This report provides an officer's overview of the analysis and investigation into Priority Action #2, and the recommended approach to where and how additional public toilets could be implemented across the municipality.

2. DISCUSSION

2.1 Public Toilet Implementation Plan

Council has forty-nine (49) public toilet facilities with at least twenty-three (23) located within public open space areas. These accommodate four (4) or more sports and leisure activities.

Co-located facilities do not always offer the same level of service to the public as stand-alone public toilets, as they are often some distance away from pedestrian areas and have restricted opening/closing times (eg. during sport training or match days). However they offer opportunities to increase the public toilet network, which was identified as a high priority in the Public Toilet Implementation Plan.

Also, Council's Play Space Strategy advocates for the installation of public toilets in high use recreation reserves and public open space, which was incorporated into the Plan, at the time of development.

In 2017, Priority Action #1, recommended seven (7) new public toilets for consideration in the Five-Year Capital Works Program, at the following locations:

- Stud Park Reserve, Rowville complete
- Brenock Park (Wally Tew) complete
- Wicks Reserve, The Basin
- Liberty Avenue, Rowville
- Lewis Park, Wantirna South
- Rowville Lakes Shopping Centre
- Railway Carpark, Upper FTG

The recommendation for Brenock Park (Wally Tew) and Lewis Park was to explore co-locatable toilets in existing infrastructure (ie. Sports Pavilions), refitted toilets or new toilets, subject to undertaking site assessments as to suitability of options. Wally Tew toilets are to be provided as part of Council's Pavilion Modular Building Program.

The Plan also recommended that the inclusion of public toilet upgrades are considered as part of the master planning process for reserves, playgrounds or sporting pavilions, as Council continues to improve recreational facilities across the municipality.

2.2 Public Toilets in Non-Council Owned Commercial Areas

The current Australian Building Regulations do not apply to open spaces, however they do apply to classified buildings. A non-Council owned shopping precinct that includes cafes or restaurants would have toilets for their customers. However, external toilets for the public are not required. The number of toilets required relates to the use of the buildings and the number of occupants.

2.3 Public Toilets by Others

The National Public Toilet Map provides the location and important information about public toilet facilities across Australia. These include privately owned toilets located within shopping centres and petrol stations, as well as toilets owned by other government organisations like Parks Victoria and Public Transport Victoria (toilets at train stations), that make a contribution to the local amenities.

2.4 Open Space Plan

Following successful upgrades to several open space reserves, it is apparent that visitors need greater access to public toilets, with a strong relationship between playgrounds and the need for

public toilets. Improved infrastructure in Council's parks, better recreation activities and enhanced experiences has led to visitors staying longer and, in turn, creating new needs.

While the 2017 Public Toilet Implementation Plan listed priority locations for new facilities and improved access, a Priority Site Assessment Summary (refer Attachment 1) has been developed to analyse and assess the identified priority sites for enhanced public toilet facilities in Council's open spaces.

Note - Standard Facility: Two unisex/family accessible toilets with baby change facilities.

3. CONSULTATION

Discussions between the teams across Open Space and Landscape Design, Facilities and Leisure, have resulted in identifying recommendations of key reserves for public toilet amenities improvements. It is anticipated that additional consultation will be undertaken with individual site stakeholders and clubs following approval to move forward with new toilets.

Below is a diagram when considering the demand for public toilets in open space.

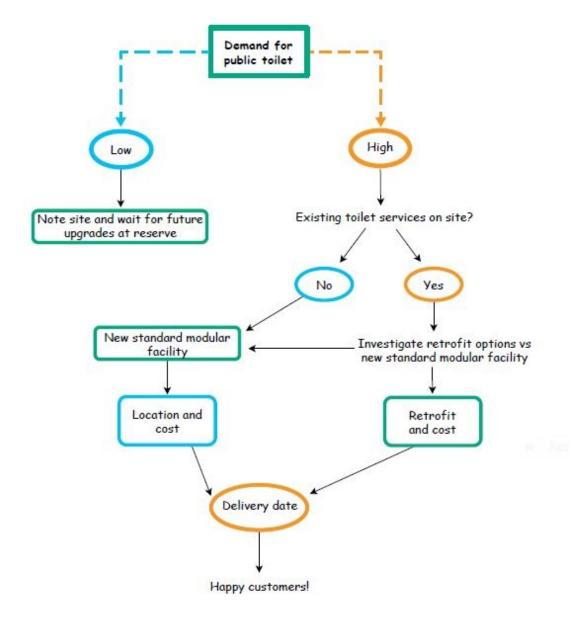


Diagram 01. Demand diagram for public toilets in open space.

3.1 Management agreements of existing toilet facilities

Across Knox there are public toilets located within community buildings such as halls and libraries which are available for general public use. These services are available only during the business hours of these facilities.

Where public toilets are co-located within an existing facility, eg. a sports pavilion, the lease agreement states that the lessee is responsible for the following:

Item	Lessee Responsibility	Council Responsibility
Regular cleaning	Х	
Reactive/Routine		х
maintenance		
Renewal		Х
Bin emptying	Х	
Opening/closing	х	

When considering the implementation of shared co-use of public toilets, and considering where a tenant is responsible and liable for a number of items as listed above, it would be fair in some cases to retain a clear direction of service and responsibility to the tenant. In other circumstances, it would be more feasible and more suitable for Council to deliver a new standalone toilet facility.

4. ENVIRONMENTAL/AMENITY ISSUES

Community health and wellbeing is improved through increased equity of access, connectivity and quality of open spaces.

When siting the location of future toilet facilitates, Council will consider the following guidelines:

- Maximise visibility for safety;
- Clearly identifiable as a public toilet. This may include the addition of a flag, post or signage;
- Easy to access. This should include no steps and minimal ramps, even and stable path surfaces and an accessible line of travel to and from carparks or other nearby facilities;
- Located close to disabled car parking where available;
- Located close to other public facilities such as playgrounds, barbeques and sporting activities;
- Located close to high pedestrian traffic areas;
- Located to provide opportunity for casual surveillance, creating enhanced perceptions of safety;
- Maximise natural light and ventilation; and
- Orientation with north facing roof where possible to facilitate solar power installation (now or into the future).

5. FINANCIAL & ECONOMIC IMPLICATIONS

Council's annual operational budget for public toilets is in the order of \$460,000, which includes cleaning, maintenance, repairs and utilities. Increased facility access would in turn increase operational maintenance costs.

Average additional operational maintenance costs, per facility, is estimated at \$7,000 per annum.

Item Cost (per annum)

- Unscheduled repair \$500
- Vandalism \$2,000
- Routine Maintenance \$1,000
- Utilities \$2,000
- Cleaning \$1,500

Total \$7,000 (per facility)

Current funding for new public toilets or upgrading of existing facilities, in line with the Public Toilet Management Policy (2016) and Public Toilet Implementation Plan (2017), is from Program No. 3020 – Project 951 – Community Toilet Replacement Program, with approximately \$1.2 million attributed over the five (5) year Action Plan addressing Priority Action #1 sites referenced above.

The revised Public Toilet Implementation Priority List totals approximately \$600,000 for delivery of four (4) public toilet facilities from Program 3020 in 2020/21 being:

- 1. Talaskia Reserve, Upper Ferntree Gully
- 2. Tormore Reserve, Boronia
- 3. Templeton Reserve, Wantirna
- 4. Scoresby Reserve, Scoresby

Council has the ability to potentially deliver a total of six (6) public toilet facilities in 2020/21 which would include:

- 5. Quarry Reserve, Ferntree Gully (Federal Funding \$1.7M for Quarry Reserve)
- 6. Gilbert Park, Knoxfield (funding and delivered as part of New Skate Pavilion)

6. SOCIAL IMPLICATIONS

Improved access to public toilets often results in increased passive surveillance and generally a reduction in vandalism and anti-social behaviour. Access to toilets is also a basic human need, which contributes to the enjoyment, amenity and length of time residents and visitors experience the municipality's many and varied public spaces.

Safety is one of the key issues that impact the usage of public toilets. The location of public toilet facilities has a direct impact on community safety and accessibility. Perception of safety is decreased where facilities are located in places with less natural surveillance, lack of lighting and removed from busier areas. The strategic location of any new proposed facility will follow the Crime Prevention Through Environmental Design (CPTED) principles.

Accessibility of public toilets by people of different ages and abilities is an important consideration. Factors that contribute to poor accessibility are: limited operational hours; inequitable distribution throughout the municipality; and non DDA compliance and lack of signage. Any new standard facility installed in Knox will, as a minimum, provide for two unisex/family accessible toilets with baby change facilities.

7. RELEVANCE TO KNOX COMMUNITY AND COUNCIL PLAN 2017-2021

Goal 1 - We value our natural and built environment

Strategy 1.1 - Protect and enhance our natural environment

Strategy 1.3 - Ensure the Knox local character is protected and enhanced through the design and location of urban development and infrastructure

Goal 4 - We are safe and secure

- Strategy 4.2 Enhance community connectedness opportunities to improve perceptions of safety
- Strategy 4.3 Maintain and manage the safety of the natural and built environment
- Strategy 4.4 Protect and promote public health, safety and amenity

8. CONFLICT OF INTEREST

Under section 80c of the Local Government Act 1989 officers providing advice to Council must disclose any interests, including the type of interest.

Author – Coordinator - Open Space and Landscape Design, Andrea Szymanski - In providing this advice as the Author, I have no disclosable interests in this report.

Officer Responsible – Director, Engineering and Infrastructure, Ian Bell - In providing this advice as the Officer Responsible, I have no disclosable interests in this report.

9. CONCLUSION

As visitation and use of our public open spaces increases, there is a need to ensure services meet the changing community needs and preferences.

Knox City Council is committed to the provision of local amenities, in protecting, improving and developing the city's infrastructure and assets to enhance social activities within the municipality. As part of this, Council is keen to provide accessible and safe public toilets to serve the local community and visitors.

The Local Government Act 1989 states that the function of a Council should include planning for and providing and maintaining services and facilities to best meet the needs of the local community and ensuring that these facilities are accessible and equitable.

Council's Public Toilet Implementation Plan identifies future community infrastructure needs and providing facilities in the right locations for a growing population. It is Council's objective to develop an integrated and adaptive approach to ensure the provision of clean, well-maintained, safe and accessible facilities throughout the municipality.

10. CONFIDENTIALITY

There are no items of a confidential nature in this report.

Report Prepared By: Coordinator - Open Space and Landscape Design (Andrea

Szymanski) and Coordinator – Facilities (Brett Anderson)

Report Authorised By: Director, Engineering and Infrastructure, Ian Bell

Attachments

1. Public Toilets in Open Space Site Assessment Summary [4.1.1 - 9 pages]

RESOLUTION

MOVED: Councillor Timmers-Leitch

SECONDED: Councillor Gill

That Councillors:

1. Endorse the proposed Public Toilet Implementation Priority List as noted in the report; and

2. Refer the design and delivery of the high priority sites, for consideration as part of the 2020/21 Capital Works Budget.

CARRIED



Assessment Summary

Public Toilets in Open Space Priority Site Assessment Summary

BORONIA

Tormore Reserve

FERNTREE GULLY

Quarry Reserve

KNOXFIELD

Gilbert Park

SCORESBY

Scoresby Reserve

UPPER FERNTREE GULLY

Talaskia Reserve

WANTIRNA

Templeton Reserve

The vision for our open space is one which will be sustainable, attractive and green. It will provide for a diversity of leisure actives, and enable people to enjoy nature, engage with others, learn and play. Our open space network will be well-connected and accessible, and contribute to the natural systems of the city.

Council's Open Space Plan 2012-2022





Tormore Reserve

Demand	High – Existing public toilet facility is in need of upgrade. A new facility will complement and enhance the current and future open space upgrades. In accordance with enhancing connectivity and use of public open space in accordance with the Boronia Renewal Strategy.
Open space upgrades	Stage 1 - completed 2016 – new cricket nets, path network around the reserve, carpark upgrade. Stage 2 – completed Oct 2019 – basketball/netball ½ court, BBQ, picnic shelter, path links, oval lighting upgrade, pedestrian solar lighting around reserve, new planting, drinking fountain and outdoor gym equipment. Stage 3 – in progress, due for delivery late 2019-playspace upgrade.
Services	Water, power & sewer at existing public toilet site
Use	The reserve services; - Boronia Hawks Football Netball Club - Boronia Cricket - adjacent Boronia West Primary School - visitors to the nearby Knox Leisureworks - local residents - families visiting the reserve for passive recreation - dog walkers -commuters accessing the Boronia Train Station
Facility Type	Standard Facility: Two unisex/family accessible toilets with baby change facilities.
Supporting infrastructure	DDA path link to facility Signage within reserve to facility
Potential location	Replace in existing location







Quarry Reserve

Demand	High –. No current public toilet. A new facility will complement and enhance the current and future open space upgrades.
Open space upgrades	Stage 1 - completed 2016 – All ability path to water's edge, pontoon, carpark, planting and revegetation. Stage 2 – in progress, due for delivery late 2019- new picnic shelter, BBQ, picnic tables, drinking fountain, lookout, fishing platforms, perimeter fence, path links and planting. Stage 3 – in progress, due for delivery mid 2020- new nature based playspace and public toilet. Stage 4 – future works – additional carparking, additional water's edge access, path links, city skyline lookout, weed eradication and planting.
Services	Limited - Water, power & sewer to be connected to nearest point
Use	The reserve services; - nature based passive recreation - Fishing - Walking groups - dog walkers - local residents - access to Dandenong Ranges National Park trails - links to Upper FTG Train Station and Activity Centre
Facility Type	Standard Facility: Two unisex/family accessible toilets with baby change facilities.
Supporting infrastructure	Signage within reserve to facility
Potential location	Adjacent to existing carpark on Quarry Road







Gilbert Park

Demand	High – Existing public toilet facility is in need of upgrade. A new public facility will complement and enhance the current and future open space upgrades
Open space upgrades	Stage 1 - completed 2014 -2018 - Skate park and diamond drainage works, lighting, ambulance access pad off Ferntree Gully Road. Stage 2 - in progress, due for delivery mid 2020-basketball/skate area, seating walls, picnic shelter, planting and skate park pavilion Stage 3 - future works - playspace upgrade, wetland design and delivery
Services	-Water, power & sewer to be connected to nearest point
Use	The reserve services; - Knox Softball and Baseball - Knox BMX & Skate Park - dog walkers - Pets in the Park KCC Event - adjacent to Knoxfield shopping strip (Ferntree Gully Road)
Facility Type	Standard Facility: Two unisex/family accessible toilets with baby change facilities.
Supporting infrastructure	Signage within reserve to facility
Potential location	Delivered as part of the skate park pavilion







Scoresby Reserve

Demand	High –Identified for delivery in the endorsed Masterplan No current public toilet amenities only within locked pavilion. A new facility will complement and enhance the current and future open space upgrades.
Open space upgrades	Stage 1 - completed 2016 – carpark upgrade. Stage 2 – completed 2018 – new carpark and tennis court upgrade Stage 3 – in progress, due for delivery mid 2020- new playspace, new social space, planting and path links. Additional works include outdoor gym equipment.
Services	Water, power & sewer at existing KCC pavilion
Use	The reserve services; - Scoresby Football Club - Scoresby Tennis Club - local residents - families visiting the reserve for passive recreation - dog walkers
Facility Type	Standard Facility: Two unisex/family accessible toilets with baby change facilities.
Supporting infrastructure	DDA path link to facility Signage within reserve to facility
Potential location	West of tennis courts or adjacent upgraded social space/carpark







Talaskia Reserve

Demand	High - Identified as a need in the 2017 Public Toilet Strategy. No current public toilet, amenities only within pavilion. A new facility will complement and enhance the current and future open space upgrades.
Open space upgrades	Stage 1 - completed end of 2018 - basketball court, tennis hot shot court, BBQ, drinking fountain, picnic shelter, running track, oval netting and planting. Stage 2 - completed mid 2019 - new toddler playground Stage 3 - due for delivery 2019/20 outdoor gym equipment, new path connections
Services	Water, power & sewer at existing KCC pavilion
Use	The reserve services; - football and cricket family activities - adjacent Upper FTG Primary School - visitors, patients and workers from adjacent William Angliss Hospital and Edward Street Nursing Home - local residents - families visiting the reserve for passive recreation - dog walkers
Facility Type	Standard Facility: Two unisex/family accessible toilets with baby change facilities.
Supporting infrastructure	DDA path link to facility Signage within reserve to facility
Potential location	In close proximity to existing pavilion near Edwards Road.





Templeton Reserve

Demand	High –No current public toilet, amenities only within pavilion. A new facility will complement and enhance the current and future open space upgrades.
Open space upgrades	Stage 1 - completed 2016 – all ability path link from carpark to pavilion and path around oval. Stage 2 – completed 2018 – playground upgrade. Stage 3 – in progress, due for delivery late 2019- carpark upgrade, multi-purpose court with soccer goals, new picnic shelter, BBQ, drinking fountain, path links, terraced spectator viewing area and outdoor gym equipment.
Services	Water, power & sewer at existing pavilion and kinder.
Use	The reserve services; - Wantirna Football Netball and Templeton Cricket Club - Wantirna Tennis club - Templeton Orchards Preschool - nearby Wantirna College - local residents - families visiting the reserve for passive recreation - dog walkers
Facility Type	Standard Facility: Two unisex/family accessible toilets with baby change facilities.
Supporting	DDA path link to facility
infrastructure	Signage within reserve to facility
Potential location	In close proximity to existing preschool building.







Public Toilets in Open Space Matrix

No	Site	Tasks	Cost Est	Rating	Rationale	Expected Delivery Date
1	Talaskia Reserve, Upper FTG	Implementation of new public toilet (Standard Facility).	\$150K	HIGH	Identified as a service gap in the Public Toilet Implementation Plan. To complement and enhance delivery of Masterplan. Services connection available close by (sewer, power and water) from existing pavilion location.	2020/21
2	Tormore Reserve, Boronia	Implementation of new public toilet (Standard Facility).	\$150K	HIGH	To complement and enhance delivery of Masterplan. Services connection available close by (sewer, power and water) from existing pubic toilet and pavilion location.	2020/21
3	Templeton Reserve, Wantirna	Implementation of new public toilet (Standard Facility).	\$150K	HIGH	To complement and enhance delivery of Masterplan. Services connection available close by (sewer, power and water) from existing pavilion and kinder building location.	2020/21
4	Quarry Reserve, Ferntree Gully	Implementation of new public toilet	\$200K (Funded by federal grant)	HIGH	To complement and enhance delivery of Masterplan. Services not currently available. Currently seeking quotes to connect closer to site.	2020/21
5	Scoresby Reserve, Scoresby	Implementation of new public toilet (Standard Facility).	\$150K	HIGH	To complement and enhance delivery of Masterplan. Services connection available close by (sewer, power and water) from and pavilion and building locations.	2020/21
6	Gilbert Park, Knoxfield	Implementation of new public toilet. (modular building attachment)	\$150K	HIGH	To complement and enhance delivery of Masterplan and to be delivered as part of the upcoming future Skate Park Pavilion.	2020/21
7	Egan Lee Reserve, Knoxfield	Consider retrofit of public access to existing facility toilets.	\$100K	MEDIUM	Identified as a service gap in the Public Toilet Implementation Plan. To complement and enhance delivery of Masterplan. Stage 1 works scheduled for delivery in late 2020.	2021/22



8	Guy Turner Reserve, Bayswater	Implementation of new public toilet (Standard Facility).	\$150K	MEDIUM	To complement and enhance delivery of existing open space and play space.	2021/22
9	Peregrine Reserve, Rowville	Implementation of new public toilet (Standard Facility).	\$200K	MEDIUM	To complement and enhance delivery of Masterplan. Stage 1 works scheduled for delivery in early 2020. No services on site (sewer, power and water)	2021/22
10	Karoo Reserve, Rowville	Implementation of new public toilet (Standard Facility).	\$150K	MEDIUM	Identified as a service gap in the Public Toilet Implementation Plan. No masterplan for site.	2022/23
11	Gilmore Park	Implementation of new public toilet (Standard Facility).	\$200K	LOW	No facilities on site. No masterplan for site. No services on site (sewer, power and water)	2022/23
12	Lewis Park	Implementation of new public toilet as part of future pavilion upgrade	\$200K	LOW	To complement and enhance delivery of Masterplan.	2022/23
13	Wantirna Reserve, Wantirna	Implementation of new public toilet as part of future pavilion upgrade	\$200K	LOW	To complement and enhance delivery of future Masterplan.	2022/23

4.2 Lease of Suite 5006, Level 5, Office Building 6, Westfield Knox City

SUMMARY: Director Knox Central, Sam Mazer

In February 2014, the Knox Central Directorate took up a lease at the Knox Central Offices known as Suite 5006, Level 5, Office Building 6, Westfield Knox City for two years. It is now proposed to continue this arrangement for another two years, commencing 10 February 2020. Please refer to Attachment 1 – Letter of Offer.

RECOMMENDATION

That Council:

- Renew the Lease for the Knox Central Offices, known as Suite 5006, Level 5, Office Building 6, Westfield Knox City for two years, commencing 10 February 2020 for a period of two years; and
- 2. Authorise the Chief Executive Officer to sign and seal the lease under delegation.

1. INTRODUCTION

In February 2014, the Knox Central Directorate took up a lease at the above premises and it is proposed to continue this arrangement for another two years.

2. DISCUSSION

Knox Central staff predominantly deal with external commercial parties and Government stakeholders and this location allows the team to continue their association with these stakeholders while remaining in close proximity to the Civic Centre. The Director Knox Central is also Council's designated relationship manager with Scentre Group (Westfield) nationally and locally, so there is additional benefit to being located on-site.

There is insufficient space in the Civic Centre to accommodate the Director's needs.

The Office Suite comprises 84.5 square metres of self-contained, secure space on Level 5 of the Westfield Shopping Centre Office Tower. Two years ago, Council undertook electrical and fit-out works to the meeting room to improve its functionality. It is not foreseen that any further work will be required to the Suite during the proposed tenancy.

Where practicable, the meeting space is made available for other Council uses, which has reduced the use of external meeting facilities. While this has not been tracked, it is estimated that in the past 12 months, the savings on external venues has largely offset the cost of the lease.

The cost of the lease is \$32,279 per annum plus GST, increasing by 3.5% in the second year. This cost is within budget.

3. CONSULTATION

No external consultation was considered necessary.

4. ENVIRONMENTAL/AMENITY ISSUES

There are no environmental or amenity issues associated with this paper or its recommendations.

5. FINANCIAL & ECONOMIC IMPLICATIONS

The proposed lease is for two years (to commence 10 February 2020). The rental for the proposed lease is \$32,279 per annum plus GST, with an increase of 3.5% in the second year. This amount is budgeted for within the Directorate's approved operating budget.

6. SOCIAL IMPLICATIONS

There are no social implications associated with this report.

7. RELEVANCE TO KNOX COMMUNITY AND COUNCIL PLAN 2017-2021

This item relates to Goal 8 – Confidence in Decision Making insofar as it enables Council's staff to be accommodated and located appropriately to ensure the successful delivery of Knox Central requirements.

8. CONFLICT OF INTEREST

Under section 80c of the Local Government Act 1989 officers providing advice to Council must disclose any interests, including the type of interest.

Author – Director Knox Central, Samantha Mazer – In providing this advice as the Author, I have no disclosable interests in this report.

Officer Responsible – Director, Knox Central, Samantha Mazer – In providing this advice as the Officer Responsible, I have no disclosable interests in this report.

9. CONCLUSION

It is recommended that the Chief Executive Officer be authorised to sign and seal all documentation pertaining to the lease of Suite 5006, Office Building 6, Westfield Knox City between Westfield Management Limited as a trustee of the WestArt Trust, SAS Trustee Corporation and Knox City Council.

10. CONFIDENTIALITY

There are no items of a confidential nature in this report.

Report Prepared By: Director Knox Central, Samantha Mazer

Report Authorised By: Chief Executive Officer, Tony Doyle

Attachments

1. Attachment 1 - Letter of Offer - Suite 5006 Knox City Tower [4.2.1 - 4 pages]

RESOLUTION

MOVED: Councillor Pearce SECONDED: Councillor Holland

That Councillors:

- 1. Renew the Lease for the Knox Central Offices, known as Suite 5006, Level 5, Office Building 6, Westfield Knox City for two years, commencing 10 February 2020 for a period of two years; and
- 2. Authorise the Chief Executive Officer to sign and seal the lease under delegation.

CARRIED

SCENTRE GROUP

13 August 2019

Ms. Samantha Mazer Knox City Council

Via Email: samantha.mazer@knox.vic.gov.au

Dear Samantha,

<u>Letter of Offer – Westfield Knox City Office Tower</u> Premises: Office Suite No. 5006.

Area:

84.50 square metres (approximately).

Lessee:

Knox City Council.

Permitted Usage:

Council Administrative Office

Lease Commencement Date:

10 February 2020

Rent Commencement Date:

10 February 2020

Lease Term:

Two Years

Minimum Rent:

\$32,279.00 per annum (plus GST currently \$3,227.90).

Outgoings:

NIL.

NB: The lessee is responsible for their own electricity and telephones

Cleaning:

The Lessee shall be responsible for their own cleaning.

Terms and Conditions:

As contained in our Current Lease Document. The terms may differ from your existing lease.

Owner and Operator of **Westfield** in Australia and New Zealand

VICTORIA OFFICE: LEASING & RETAIL SOLUTIONS

Westfield Doncaster, Level 5, 619 Doncaster Road, Doncaster VIC 3108 Australia P.O. Box 418, Doncaster 3108 Australia

SCENTRE SHOPPING CENTRE MANAGEMENT (VIC) PTY LTD ABN 13 007 280 908

Licensed Estate Agent under Estate Agents Act 1980 · Nick Loukides - Licensed Estate Agent

Westfield Doncaster, Level 5, 619 Doncaster Road, Doncaster VIC 3108 Australia · P.O. Box 418, Doncaster 3108 Australia

Level 30, 85 Castlereagh Street, Sydney NSW 2000 Australia · GPO Box 4004 Sydney NSW 2001 Australia · T +61 (02) 9358 7000 · scentregroup.com

Rent Reviews:

The rental shall increase annually by 3.5%.

GST:

GST will be payable on rent and other payments under the lease. Where included in this letter, the figures representing the GST amount payable under the lease are calculated at the current GST rate of ten percent (10%). If the GST rate under the GST legislation increases or decreases, the relevant GST amount payable will increase or decrease accordingly.

Security Deposit:

The Lessor acknowledges that a security deposit of \$5,530.43 is currently being held against your existing premises. As the total amount required under the lease is \$5,917.82, the Lessor advises we will require a cheque for the difference being \$387.39. Alternatively, the Lessee may establish a Bank Guarantee for the new amount. Please note that Bank Guarantees with expiry dates will not be accepted.

Public Liability Insurance:

Evidence of a current Public Liability Insurance Policy, in the name of the lessee and the lessor, for an amount not less than \$20,000,000.00 must be provided before the Lease will be executed by the Lessor.

Direct Debit:

The Lessor will require the Lessee to complete and return a Direct Debit form for the payment of rent and all other monies. The Direct Debit form will be required upon the acceptance of the Lessor's Proposal.

Legal Fees:

The lessor will be responsible for the legal fees associated in preparing the lease.

Would you please sign a copy of this proposal as your acceptance of our offer and return it within seven days.

After receipt of your advice, our standard form of Lease will be forwarded to you (or your Solicitors) and you will be required to execute and return that Lease to our Solicitors within fourteen days. We reserve the right to withdraw our offer to lease the above premises to you until such time as the executed Lease is returned to our Solicitors.

Should you have any queries in regard to this proposal, please do not hesitate to contact the undersigned.

We look forward to hearing from you

Yours Sincerely,

Peter Screen

Commercial Property Manager Telephone: 0418 298 007

Email: pscreen@scentregroup.com

Signed on behalf of the Lessee	
We/I accept the above offer to now be incurred by me/us in prepa	lease the premises. We/I understand that legal fees w ring the lease.

LESSEE CONTACT INFORMATION

Lessee:				
Documentation to be sent to:				
For the attention of:				_
Electronic Service of Documents pre	ferred:	YES	□ NO	
Email address:				
Contact Phone number:				
Full Names and Residential Addresse	es of Directo	ors/Franchisees/Gua	arantors	
Name:	***************************************			
Address:				
Name:	lankelen saara			_
Address:	P-1-7			
				_

4.3 Updated Residential Design Guidelines Document

SUMMARY: Strategic Planner, City Futures, Joshua Robb

The purpose of this report is to seek Council's approval of minor content changes that have been made to the Knox Residential Design Guidelines 2015 (the Guidelines). The Guidelines need to be updated to reflect changes in the Knox Planning Scheme (the Scheme), the municipality's visual brand identity and to improve the overall clarity of the document.

Subsequent to Council's approval, this report also seeks Council's authorisation for the Director City Development to make future style, design and content changes to the Knox Residential Design Guidelines 2015 (revised 2019) to ensure the guidelines continue to remain up to date with the Knox Planning Scheme and other relevant Council policies, provided the intent remains unchanged.

RECOMMENDATION

That Council:

- 1. Note the proposed changes to the Knox Residential Design Guidelines 2015 as summarised in Attachment 2; and
- 2. Approve the Knox Residential Design Guidelines 2015 (revised 2019) as shown in Attachment 1; and
- Subject to the approval of the Knox Residential Design Guidelines 2015 (revised 2019), authorise the Director City Development to make style, design and content changes to the Knox Residential Design Guidelines 2015 (revised 2019) to ensure it remains up to date with the Knox Planning Scheme and other relevant Council policies, provided the intent remains unchanged.

1. INTRODUCTION

On 27 January 2015, Council adopted the Knox Housing Strategy 2015 (the Housing Strategy) and the Knox Residential Design Guidelines 2015. Council also authorised the Director City Development to make design and style changes to the Guidelines, but not the content.

The Guidelines need to be updated to reflect changes in the Knox Planning Scheme (the Scheme), the municipality's visual brand identity and to improve the overall clarity of the document. As the changes include minor alterations to content and are in addition to design and style changes, Council approval is required. The updated Knox Residential Design Guidelines 2015 (revised 2019) are within Attachment 1. A summary table of the proposed changes is in Attachment 2.

2. DISCUSSION

The Guidelines were created to complement the Knox Housing Strategy 2015. They explains and provides guidance for the preferred type of housing in different residential areas in the municipality; to encourage new development that promotes and enhances the existing character of an area. It is a highly visual, user friendly document designed to be used by developers, designers and the broader community with aims to improve the quality, design, sustainability and accessibility of residential development.

Since the adoption of the Guidelines in 2015, a number of changes have occurred and the document requires updating to align with the Knox Planning Scheme and recent amendments.

Content changes were made to the Guidelines to improve clarity, update relevant terminology and reflect recent amendments to the Scheme. Most of the changes are minor and inconsequential and do not affect the original intent of the Guidelines, such as the addition of a contents page, updating terminology and the rewording of text to improve clarity and alignment with the provisions of the Scheme.

Additionally, there are some minor changes made to reflect new content. This includes:

- The identification of the Ferntree Gully and Upper Ferntree Gully Activity Centres. The Guidelines were prepared prior to the completion of structure plans and an accompanying planning scheme amendment for these activity centres. Council has since adopted structure plans for these activity centres and controls have been introduced into the Scheme. Consequently, the Guidelines have been updated to reflect these centres and ensure consistency with the Scheme.
- The reference to garden area requirements. Amendments VC110 (May 2017) and VC 143 (May 2018) were prepared by the Minister for Planning and introduced changes to the residential zones including garden area requirements into the Scheme. The Guidelines have been updated to reflect a garden area requirement of 25% to 35% depending on lot sizes.
- The reference to Environmentally Sustainable Development (ESD) objectives.
 Amendment C150 (December 2017) was prepared by Council officers and introduced an ESD local policy into the Scheme and the Guidelines have been updated to reference the local policy.

Given the above changes to the Scheme, there are currently contradictions between the Scheme and the Knox Residential Design Guidelines 2015, which this revision addresses.

The above changes have also provided an opportunity for the Guidelines to be updated to reflect the municipality's visual brand identity through various style and design updates.

Subject to Council's approval of the revised Guidelines (Attachment 2), this report seeks authorisation from Council to allow the Director City Development to make future style, design and content changes to the revised Guidelines, provided the intent of the document remains unchanged. This will ensure the Guidelines continue to remain current and can be updated in a timely manner to reflect future changes to the Scheme or any other relevant Council policy.

3. CONSULTATION

Council's Communications, City Planning and Building and City Futures teams were consulted and provided feedback on the preparation of the revised Guidelines.

4. ENVIRONMENTAL/AMENITY ISSUES

The Guidelines encourage a reduction in development intensity in Bush Suburban and Knox Neighbourhood areas, allowing more space for the retention and planting of canopy trees, and directing more development to areas well-serviced by public transport and other infrastructure in Local Living and Activity Areas.

The Guidelines also have beneficial amenity impacts by improving the design quality of development through the application of specific design guidelines, including building heights and setbacks.

5. FINANCIAL & ECONOMIC IMPLICATIONS

Preparation of the revised Guidelines have been made with the City Futures operating budget. Future revisions will continue to be absorbed by the City Futures operating budget.

6. SOCIAL IMPLICATIONS

No further social implications are expected as a result of revising the Guidelines.

7. RELEVANCE TO KNOX COMMUNITY AND COUNCIL PLAN 2017-2021

The proposed changes to the Guidelines are consistent with, and will implement, the following objectives and strategies of the Knox Community and Council Plan 2017-2021, as outlined below:

Goal 1 – We value our natural and built environment.

Strategy 1.3 - Ensure the Knox local character is protected and enhanced through the design and location of urban development and infrastructure.

Goal 2 – We have housing to meet our changing needs.

Strategy 2.1 - Plan for a diversity of housing in appropriate locations.

Strategy 2.2 - Encourage high quality sustainable design.

8. CONFLICT OF INTEREST

Under section 80c of the Local Government Act 1989 officers providing advice to Council must disclose any interests, including the type of interest.

Author - Strategic Planner, City Futures, Joshua Robb - In providing this advice as the Author, I have no disclosable interests in this report.

Officer Responsible – Director, City Development, Matt Kelleher - In providing this advice as the Officer Responsible, I have no disclosable interests in this report.

9. CONCLUSION

This report seeks Council's approval of the Residential Design Guidelines 2015 (revised 2019) included in Attachment 1 to reflect changes in the Knox Planning Scheme (the Scheme), the municipality's visual identity and to improve the overall clarity of the document.

It also seeks Council's approval to authorise the Director City Development to make future style, design and content changes to the document to ensure it remains up to date with the Knox Planning Scheme and other relevant Council policy, provided the intent remains unchanged.

10. CONFIDENTIALITY

There are no items of a confidential nature in this report.

Report Prepared By: Strategic Planner, City Futures, Joshua Robb

Report Authorised By: Director, City Development, Matt Kelleher

Attachments

1. Attachment 1 - Knox Residential Design Guidelines 2015 (revised 2019) [4.3.1 - 32 pages]

2. Attachment 2 - Table of changes [4.3.2 - 1 page]

RESOLUTION

MOVED: Councillor Timmers-Leitch

SECONDED: Councillor Gill

That Councillors:

- 1. Note the proposed changes to the Knox Residential Design Guidelines 2015 as summarised in Attachment 2; and
- 2. Approve the Knox Residential Design Guidelines 2015 (revised 2019) as shown in Attachment 1; and
- 3. Subject to the approval of the Knox Residential Design Guidelines 2015 (revised 2019), authorise the Director City Development to make style, design and content changes to the Knox Residential Design Guidelines 2015 (revised 2019) to ensure it remains up to date with the Knox Planning Scheme and other relevant Council policies, provided the intent remains unchanged.

CARRIED



2019-11-11 - Strategic Planning Committee	Attachment 4.3.1

Knox City Council Residential Design Guidelines

Residential Design Guidelines

Adopted 2015. Revised 2019



What you told Council	2
What are the Guidelines?	3
Why do we need them?	3
Where do the Guidelines apply?	4
Where do the Guidelines not apply?	4
How do the Guidelines work?	5
Residential Policy Map	6
Bush Suburban	7
Knox Neighbourhood	11
Local Living	15
Activity Areas	19
Housing Type Guidelines	23
Detached Dwellings	24
Dual Occupancy	25
Villa Units	26
Town Houses	27
Apartments	28



2019-11-11 - Strategic Planning Committee

3

What are the Guidelines?

The Knox City Council Residential Design Guidelines explain what types of housing can be built where in Knox. The Guidelines contain a set of preferred housing types and design requirements for areas of Knox:

- · Bush Suburban (limited change)
- Knox Neighbourhood (incremental change)
- · Local Living (moderate change)
- Activity Areas (substantial change)

New residential development in Knox must be designed according to the requirements for the relevant area and preferred housing type (e.g. maximum building height, minimum areas of private open space, number of trees to be planted etc).

Why do we need them?

Knox has a highly valued 'green and leafy' character. These guidelines seek to ensure new development promotes and enhances this character. More and different types of housing are also required to meet the needs of current and future residents. To achieve both, a balanced approach is needed. In line with Council's Housing Strategy, the Guidelines aim to direct more new housing to areas with good services and infrastructure (Activity Areas and Local Living areas) and away from areas with special local character and significant environmental values (Knox Neighbourhood and Bush Suburban areas). The Guidelines also aim to improve the quality, design, sustainability and accessibility of residential development across all areas where they apply.



Knox Residential Design Guidelines

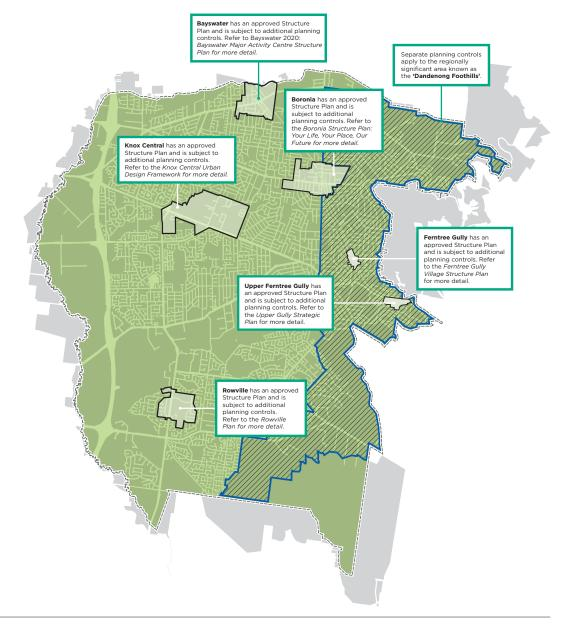
2019-11-11 - Strategic Planning Committee

Where do the Guidelines apply?

These Guidelines apply in zones that allow residential developments, outside of activity centres. Developments in the 'Dandenong Foothills' are subject to additional controls.

Where do the Guidelines not apply?

The Guidelines do not apply to areas shown on the map with a black outline. These areas are subject to additional planning controls. Long term plans (called 'Structure Plans') have already been prepared for these areas. Structure Plans guide how and where development should occur, and ways to improve services and facilities in the area. Planning controls in these areas include, for example, height controls to protect views to the Dandenong Ranges, landscaping requirements and advertising signage. For more information on these areas, please refer to the relevant Structure Plan on Council's website (www.knox.vic.gov.au) or speak with a Council Planner.





Which 'Residential Area' am I in?


Use the Residential Policy Map on the following page to identify which 'Residential Area Type' you are in.

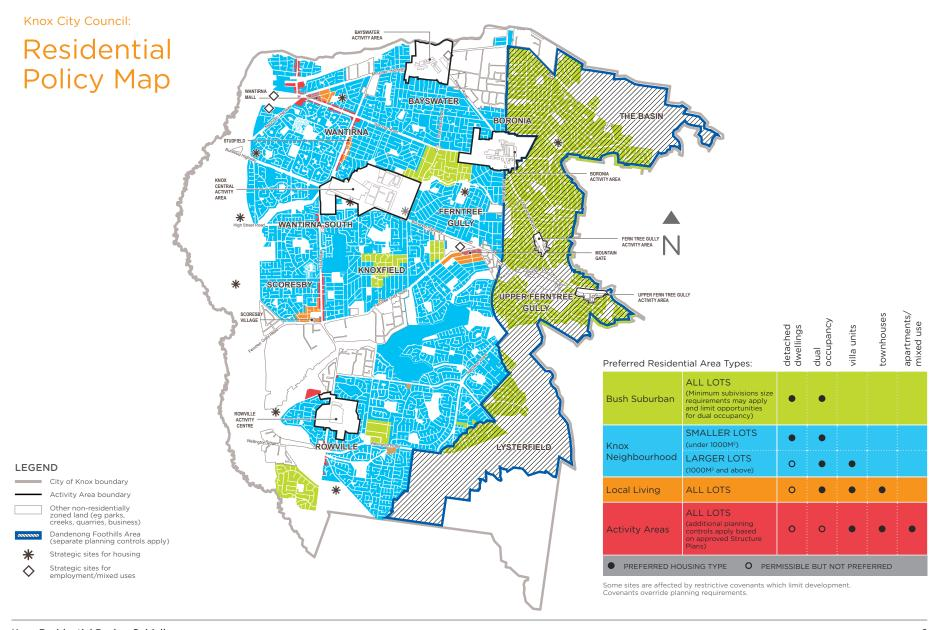
Which 'Housing Types' are preferred for my lot size in this area?

Use the table on the following page to identify which 'Housing Types' are preferred for your area and lot size.

Apply the relevant 'Residential Area Guidelines' AND 'Housing Type' Guidelines

Two sets of Guidelines will apply, based on 'Residential Area Type' (eg Knox Neighbourhood) – see pages 7-22, and 'Housing Type' (eg dual occupany) – see pages 23-28.



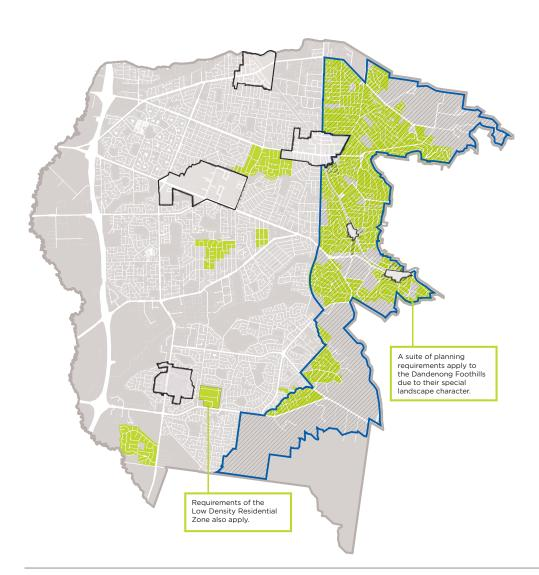


Knox Residential Design Guidelines

Bush Suburban

Residential Area Type: **Bush Suburban**





What are Bush Suburban areas?

Bush Suburban areas are focussed on the areas in Knox that have distinctive and significant environmental and biological values.

Living in a Bush Suburban area means:

- Living amongst significant flora and fauna that is important to both Knox and greater Melbourne.
- Living in a location where protection of the natural environment is more important than increasing urban development.

Preferred Future Character

Bush Suburban areas will:

- Contribute to the protection and enhancement of Knox's distinctive environmental and biological values.
- Continue to be low-scale neighbourhoods, characterised mostly by detached houses, where significant indigenous and native vegetation is retained and complemented.

The amount and scale of new housing is limited to detached dwellings and some dual occupancies.

Residential Area Type: Bush Suburban



SITE COVERAGE	
Maximum building footprint including outbuildings, garages etc	40%*
Minimum permeable surface allocated to landscaping (excluding paving, paths, driveways, garden area requirements)	25%*
FRONT SETBACKS	
Front setback	9m (or average of adjoining allotments)
Second street setback (corner lots)	5m*
Increased front setback to garage/carport (includes dwelling fronting side street)	Yes
Upper level setbacks	minimum 1m
PRIVATE OPEN SPACE	
Minimum width of Secluded Private Open Space (SPOS)	5m*
Encourage northern orientation of SPOS	Yes
Minimum side/rear area of SPOS accessible from a living room (excluding balconies)	60m ^{2*}
Minimum area of private open space (balconies and roof top gardens not preferred)	80m²
(Preferred minimum area: balconies 8m², roof top 10m², preferred minimum width: balconies 1.8m, roof top 2m)	
Garden area requirement (depending on lot size)	25%-35%
MAXIMUM HEIGHTS	
Roofs to be pitched, hipped or gabled	Yes
Roof - some allowance considered for architectural features and slope of land	8m - NRZ 9m - GRZ
Storeys	2*
SIDE AND REAR SETBACKS (dwelling)	
Side and rear setback (other than garages and carports)	1m*
North-facing habitable room windows setback from boundary	As per ResCode
Maximum height for carports/walls on boundaries to neighbouring properties excluding south side unless adjoining wall greater than 3m average height	3.6m
Maximum height at 1m off side boundary to neighbouring properties	3.6m
Maximum height at $2m$ off side boundary to neighbouring properties excluding rear $10m$ south side	6.9m

GARAGES/ CARPORTS	
Maximum length of garage or carport (average 3m high, maximum 3.6) to be 10m plus percentage of remaining boundary	10%*
CANOPY TREES	
Encourage retention of existing trees and planting of canopy trees. For guidance on tree species, refer to the Knox Landscape Guidelines.	Yes
Trees to have 20m² permeable surface to surrounds of 3 metres minimum width, trees in close proximity to each other may have 50% of area reduced for each subsequent tree e.g. 2 trees 30m², 3 trees 40m² shared zone.	Yes*
Minimum number of canopy trees. 1 per/	150m ^{2*}
Minimum number of canopy trees in front setback per 5m of width of site 1*	
Minimum number of canopy trees per area of secluded private open space	1*
Note: A canopy tree is a perennial woody plant that reaches more than five (5) metres in height	
Note: Retention of existing trees is preferred with planting of new trees additional/ supplementary to meeting requirements above	
Note: Tree trunk must not be planted within easements	
Note: Plants for food production (e.g. fruit trees, veggie patch etc.) encouraged	
Note: Appropriate building footprints required to allow for large trees	
Note: Where trees have been proposed, advice should be sought from a Geotechnical Engineer on footing design.	
Note: Environmentally Sustainable Development (ESD) objectives are to be achieved, as per Clause 22.04 of the Knox Planning Scheme.	

*Indicates a variation from, or addition to, ResCode requirements.

ResCode is Victorian Government legislation that prescribes requirements for the siting and design of dwellings and associated buildings. The controls are applied through Clause 54, 55 & 56 of the Knox Planning Scheme. ResCode requirements not specified in these guidelines (e.g. overlooking, overshadowing) continue to apply to all developments.

planning-schemes.delwp.vic.gov.au/schemes/knox/ordinance/32_08s05_knox.pdf planningschemes.dpcd.vic.gov.au/schemes/knox/ordinance/22_lpp04_knox.pdf

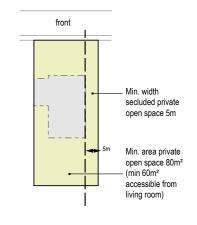
Residential Area Type: Bush Suburban

Knox Residential Design Guidelines

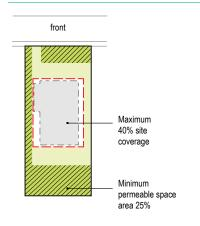
SETBACKS

Minimum front setback 9m or average of adjoining allotments Side setbacks Rear setback

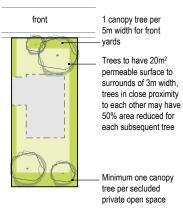
PRIVATE OPEN SPACE



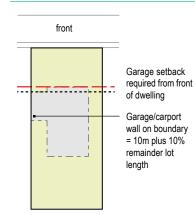
SITE COVERAGE



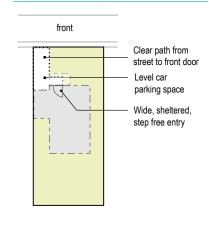
LANDSCAPING



GARAGES



ACCESSIBILITY

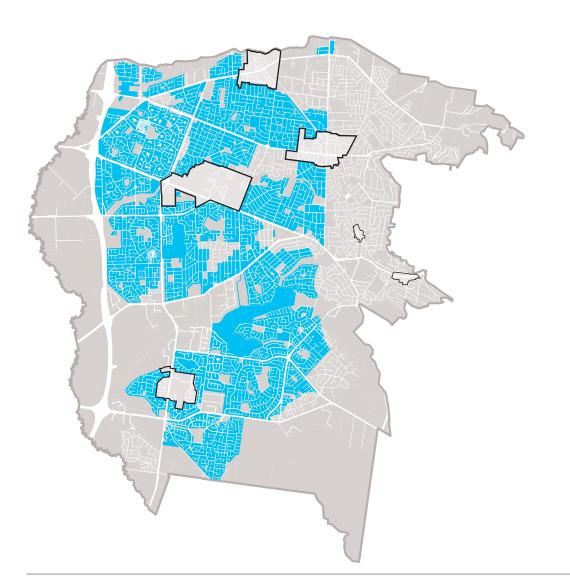


Note: images are indicative only



Residential Area Type: Knox Neighbourhood





What are Knox Neighbourhood Areas?

Knox Neighbourhood areas have the characteristics that many people value about living in Knox – a sense of open space, fresh air, and trees. In this sense, they are 'typical Knox' and they represent the majority of our residential areas.

Some areas have access to bus services, but in many locations the car is the main way of getting around.

Living in a Knox Neighbourhood area means:

- Living in an area which embodies the Knox character of green and leafy streets, backyards and mostly detached houses.
- Living in a street that is mostly single or double storey detached houses.

Preferred Future Character

Knox Neighbourhood areas will:

- Continue to be low-scale neighbourhoods, characterised by detached houses and dual occupancies; with some villa units on larger blocks.
- Retain their green and leafy identity and character through the retention of front and back yards, and the retention and planting of trees and vegetation.
- Not be appropriate for more intensive styles of dwellings.

Preferred dwelling types are detached dwellings and dual occupancies. Some larger blocks may be able to accommodate villa unit style dwellings.

Residential Area Type: Knox Neighbourhood



SITE COVERAGE	
Maximum building footprint including outbuildings, garages etc	60%
Minimum permeable surface allocated to landscaping (excluding paving, paths, driveways, garden area requirements)	20%
FRONT SETBACKS	
Front setback	9m (or average of adjoining allotments)
Second street setback (corner lots)	4.5m*
Increased front setback to garage/ carport (includes dwelling fronting side street)	Yes
Upper level setbacks	1m*
PRIVATE OPEN SPACE	
Minimum width of Secluded Private Open Space (SPOS)	5m*
Encourage northern orientation of SPOS	Yes
Minimum side/rear area of SPOS accessible from a living room (excluding balconies)	60m ^{2*}
Minimum area of private open space (Balconies and roof top gardens not preferred)	80m²
(Preferred minimum area: balconies $8m^2$, roof top $10m^2$, preferred minimum width: balconies $1.8m$, roof top $2m$)	
Garden area requirement (depending on lot size)	25%-35%
MAXIMUM HEIGHTS	
Roofs to be pitched, hipped or gabled	Yes
Roof - some allowance considered for architectural features and slope of the land	9m
Storeys	2*
SIDE AND REAR SETBACKS	
Side and rear setbacks (other than garages and carports)	As per ResCode
Maximum height for carports/walls on boundaries to neighbouring properties excluding south side unless adjoining wall greater than 3m average height	3.6m
Maximum height at 1m off side boundary to neighbouring properties	3.6m
Maximum height at 2m off side boundary to neighbouring properties excluding rear 10m south side	6.9m

GARAGES/ CARPORTS	
Maximum length of garage or carport (average 3m high, maximum of 3.6m) to be 10m plus percentage of remaining boundary	As per ResCode
CANOPY TREES	
Encourage retention of existing trees and planting of canopy trees. For guidance on tree species, refer to the Knox Landscape Guidelines.	Yes
Trees to have 20m² permeable surface to surrounds of 3 metres minimum width, trees in close proximity to each other may have 50% of area reduced for each subsequent tree e.g. 2 trees 30m², 3 trees 40m² shared zone.	Yes*
Minimum number of canopy trees. 1 per/	175m ^{2*}
Minimum number of canopy trees in front setback per 5m of width of site	1*
Minimum number of canopy trees per area of secluded private open space	1
Note: A canopy tree is a perennial woody plant that reaches more than five (5) metres in height	
Note: Retention of existing trees is preferred with planting of new trees additional/ supplementary to meeting requirements above	
Note: Tree trunk must not be planted within easements	
Note: Plants for food production (e.g. fruit trees, veggie patch etc.) encouraged	
Note: Appropriate building footprints required to allow for large trees	
Note: Where trees have been proposed, advice should be sought from a Geotechnical Engineer on footing design	
Note: Environmentally Sustainable Development (ESD) objectives are to be achieved, as per Clause 22.04 of the Knox Planning Scheme.	


ResCode is Victorian Government legislation that prescribes requirements for the siting and design of dwellings and associated buildings. The controls are applied through Clause 54, 55 & 56 of the Knox Planning Scheme. ResCode requirements not specified in these guidelines (e.g. overlooking, overshadowing) continue to apply to all developments.

^{*}Indicates a variation from, or addition to, ResCode requirements.

14

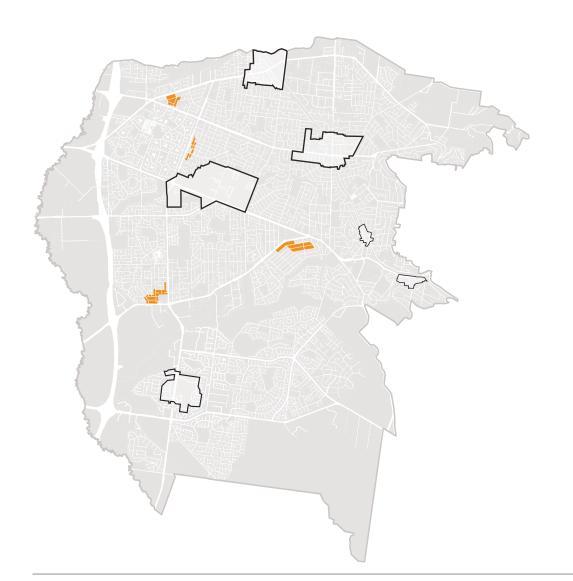
Residential Area Type: Knox Neighbourhood **SETBACKS PRIVATE OPEN SPACE** SITE COVERAGE front front front Minimum front setback 9m or average of adjoining allotments Min. width secluded private open space 5m Maximum 80% site coverage Side setbacks Min. area private open space 80m² (min 60m² Min. permeable space area 20% Rear setback accessible from living room) **LANDSCAPING** GARAGES **ACCESSIBILITY** Minimum 1 canopy front front tree per 5m width front for front yards Clear path from Trees to have 20m2 street to front door permeable surface to Garage setback Level car surrounds of 3m width, required from front parking space trees in close proximity of dwelling to each other may have Wide, 50% area reduced for Garage/carport sheltered, step each subsequent tree wall on boundary free Minimum 1 canopy = 10m plus 25% entry tree per area of remainder lot secluded private length. Average open space height 3m, max Minimum one 3.6m canopy tree per 175m² Note: images are indicative only **Knox Residential Design Guidelines**

Local Living



Residential Area Type: Local Living





What are Local Living Areas?

Local Living areas are focussed around a few of our larger local 'villages'. These areas are within walking distance of local shops and have access to several transport options to get to other locations within and beyond Knox. Most of these areas are located close to the SmartBus route.

Living in a *Local Living* area means:

- Being able to walk to your local shops if you want to and having several ways of getting to the larger services and facilities (bus, walk, car or bike).
- Living close to your local 'village' shops.
- Living in an area that's mostly detached houses, villa units and townhouses

Preferred Future Character

Local Living areas will:

- Contribute to creating quality designed detached houses, dual occupancies, villa units and townhouses.
- Contribute to and enhance Knox's green and leafy identity and character
- Enhance the 'village feel' of local shopping areas, whilst providing different styles, types and design of housing that is well located.

A mix of well designed dual occupancies, villa units and townhouses are the preferred housing types.

Residential Area Type: Local Living



SITE COVERAGE	
Maximum building footprint including outbuildings, garages etc	60%
Minimum permeable surface allocated to landscaping (excluding paving, paths, driveways, garden area requirements)	20%
FRONT SETBACKS	
Front setback	9m (or average of adjoining allotments)
Second street front setback (corner lots)	4m*
Increased front setback to garage/ carport (includes dwelling fronting side street)	Yes
Upper level setbacks	Yes
PRIVATE OPEN SPACE	
Minimum width of Secluded Private Open Space (SPOS)	3m
Encourage northern orientation of SPOS	Yes
Minimum side/rear area of SPOS accessible from a living room (excluding balconies)	25m²
Minimum area of private open space including balcony or roof top gardens	40m²
(Preferred minimum area: balconies 8m², roof top 10m², preferred minimum width: balconies 1.8m, roof top 2m)	
Garden area requirements (depending on lot size)	25%-35%
MAXIMUM HEIGHTS	
Roof - some allowance considered for architectural features and slope of the land	9m*
SIDE AND REAR SETBACKS	
Side and rear setbacks	As per ResCode
Maximum height at 4.1m off site boundary	As per ResCode
Maximum height for carports/walls on boundaries to neighbouring properties excluding south side unless adjoining wall greater than 3m average height	3.6m
Maximum height at 1m off side boundary to neighbouring properties	3.6m
Maximum height at 2m off side boundary to neighbouring properties	6.9m

GARAGES/ CARPORTS	
Maximum length of garage or carport on boundary (average 3m high, maximum 3.6m) to be 10m plus percentage of remaining boundary.	As per ResCode
CANOPY TREES	
Encourage retention of existing trees and planting of canopy trees. For guidance on tree species, refer to the Knox Landscape Guidelines.	Yes
Trees to have 20m² permeable surface to surrounds of 3 metres minimum width, trees in close proximity to each other may have 50% of area reduced for each subsequent tree e.g. 2 trees 30m², 3 trees 40m² shared zone.	Yes*
Minimum number of canopy trees. 1 per/	200m ^{2*}
Minimum number of canopy trees in front setback per 5m of width of site	1*
Note: A canopy tree is a perennial woody plant that reaches more than five (5) metres in height	
Note: Retention of existing trees is preferred with planting of new trees additional/ supplementary to meeting requirements above	
Note: Tree trunk must not be planted within easements	
Note: Plants for food production (e.g. fruit trees, veggie patch etc.) encouraged	
Note: Appropriate building footprints required to allow for large trees	
Note: Where trees have been proposed, advice should be sought from a Geotechnical Engineer on footing design	
Note: Environmentally Sustainable Development (ESD) objectives are to be achieved, as per Clause 22.04 of the Knox Planning Scheme.	
DWELLING DIVERSITY	

1-2 bedroom dwelling


For developments of three or more dwellings, at least one in three should be a

*Indicates a variation from, or addtion to, ResCode requirements.

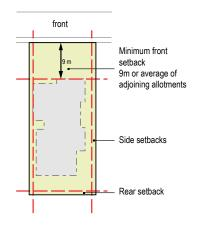
ResCode is Victorian Government legislation that prescribes requirements for the siting and design of dwellings and associated buildings. The controls are applied through Clause 54, 55 & 56 of the Knox Planning Scheme. ResCode requirements not specified in these guidelines (e.g. overlooking, overshadowing) continue to apply to all developments.

Residential Area Type: Local Living

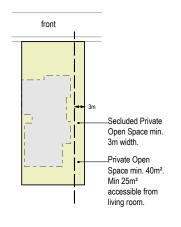




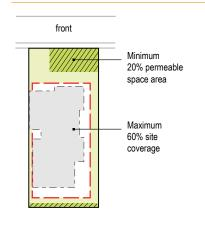
SETBACKS



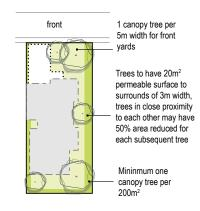
PRIVATE OPEN SPACE



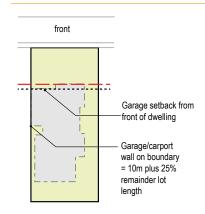
SITE COVERAGE



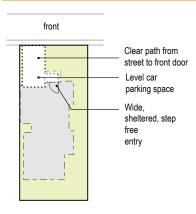
LANDSCAPING



GARAGES

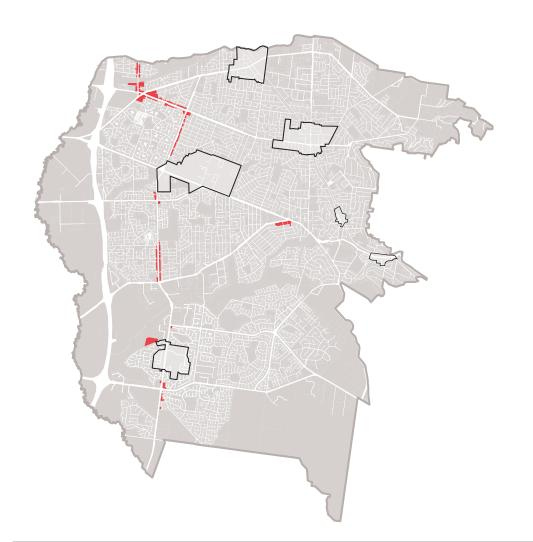


ACCESSIBILITY



Note: images are indicative only





What are Activity Areas?

Like most areas of Knox, Activity Areas have a green and leafy character and a strong local identity. These are areas that are either located on the SmartBus route or are close to regional infrastructure such as train stations, bus interchanges, universities, large shopping areas, leisure facilities and employment opportunities. These areas are well serviced with public transport, having either a train station or regular bus service.

Living in an Activity Area means:

- Having several ways of getting around for short and long trips such as train, bus, car, bike or on foot.
- Being able to conduct your day-to-day business close to home if you want to – shopping, doctors, education, entertainment and leisure activities.
- Living in a location that can cater for different lifestyles

 first home buyers, families, empty nesters and single
 people.
- Being able to move house as your needs change, and still stay in the local area.

Preferred Future Character

Activity Areas will:

- See a greater change in housing styles than other areas in Knox
- Balance the retention of the green and leafy character, whilst allowing more intensive residential development.
- Allow more people to live close to everyday and specialized services to support their needs and lifestyle changes.
- Contribute to quality residential design that is welldesigned both architecturally and functionally, to enhance the quality of living in Activity Areas in Knox.

Preferred dwelling types are villa units, townhouses and apartments.

Residential Area Type: Activity Areas



SITE COVERAGE	
Maximum building footprint including outbuildings, garages etc	60%
Minimum permeable surface allocated to landscaping (excluding paving, paths, driveways, garden area requirements)	20%
FRONT SETBACKS	
Front setback	6m (or average of adjoining allotments)
Second street front setback (corner lots)	3m
Upper level setbacks	Yes
PRIVATE OPEN SPACE	
Encourage northern orientation of Secluded Private Open Space (SPOS)	Yes
Minimum area of SPOS, including balcony or roof top gardens	25m² courtyard
(width: balconies 1.8m, roof top 2m, courtyard 3m)	10m² roof 15m² balconies
MAXIMUM HEIGHTS	
Roof - some allowance considered for architectural features and slope of land	13.5m
SIDE AND REAR SETBACKS	
Side and rear setbacks	As per ResCode
Maximum height at 4.1m off side boundary to neighbouring properties	9m
Maximum height for carports/walls on boundaries to neighbouring properties excluding south side unless adjoining wall greater than 3m average height	3.6m
Maximum height at 1m off side boundary to neighbouring properties	3.6m
Maximum height at 2m off side boundary to neighbouring properties 6.9m	6.9m
0.10.050/0.100070	
GARAGES/ CARPORTS	
Maximum length of garage or carport (average 3m high, maximum 3.6m) to be 10m plus percentage of remaining boundary.	As per ResCode
Maximum length of garage or carport (average 3m high, maximum 3.6m) to be	As per ResCode 5.5m

For consolidated development with over 45m frontage width, which has	Apply
dual frontages to road reserves, a minimum 2.5m public access way is to be	
provided. For more information on how to design for universal access refer	
to the State Government's 'Build for Life' guide or the Federal Government's	
'Livable Housing Design Guidelines'.	

CANOPY TREES	
Encourage retention of existing trees and planting of canopy trees. For guidance on tree species, refer to the Knox Landscape Guidelines.	Yes
Trees to have 20m² permeable surface to surrounds of 3 metres minimum width, trees in close proximity to each other may have 50% of area reduced for each subsequent tree e.g. 2 trees 30m², 3 trees 40m² shared zone.	Yes*
Minimum number of canopy trees. 1 per/	250m ² *

Minimum number of canopy trees in front setback per 5m of width of site

Note: A canopy tree is a perennial woody plant that reaches more than
five (5) metres in height

Note: Retention of existing trees is preferred with planting of new trees additional/supplementary to meeting requirements above

Note: Tree trunk must not be planted within easements

Note: Plants for food production (e.g. fruit trees, veggie patch etc.) encouraged

Note: Appropriate building footprints required to allow for large trees

Note: Where trees have been proposed, advice should be sought from a Geotechnical Engineer on footing design

Note: Environmentally Sustainable Development (ESD) objectives are to be achieved, as per Clause 22.04 of the Knox Planning Scheme.

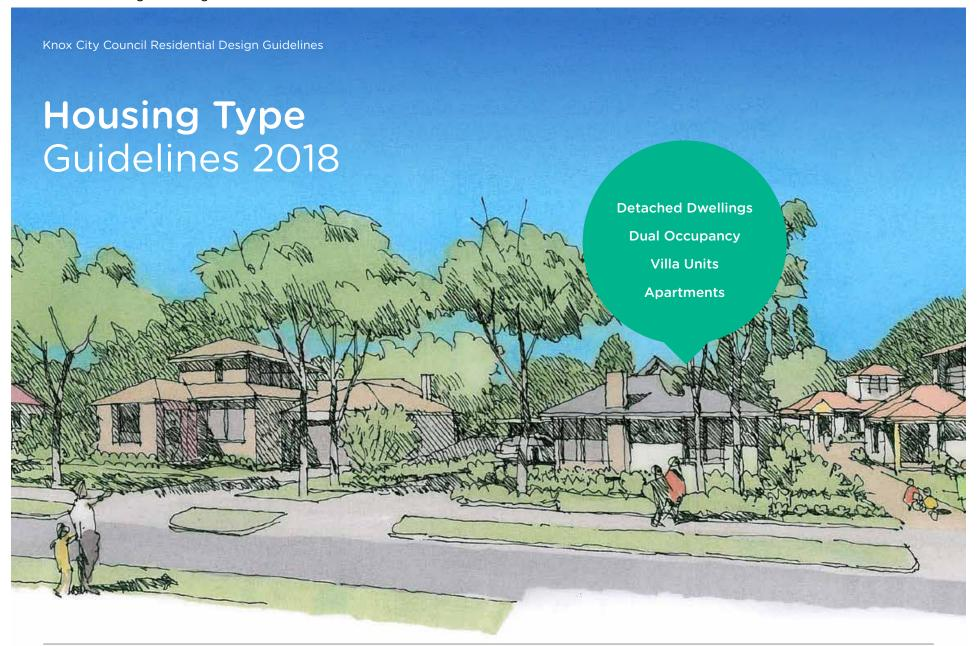
DWELLING DIVERSITY

For developments of three or more dwellings, at least one in three should be a 1-2 bedroom dwelling

ResCode is Victorian Government legislation that prescribes requirements for the siting and design of dwellings and associated buildings. The controls are applied through Clause 54, 55 & 56 of the Knox Planning Scheme. ResCode requirements not specified in these guidelines (e.g. overlooking, overshadowing) continue to apply to all developments.

^{*} Indicates a variation from, or addition to, ResCode requirements.

Residential Area Type: Activity Areas 00000 **SETBACKS** PRIVATE OPEN SPACE SITE COVERAGE front front front Minimum front setback 6m or Minimum average of adjoining permeable space allotments area 20% Maximum 60% Min Private Open Space 15m² per site coverage dwelling Rear setback **LANDSCAPING** GARAGES **ACCESSIBILITY** front front front Clear path from street to front door 1 canopy tree per Level car 5m width for front parking space yards Garage setback Wide, sheltered, from front of step free entry building, where applicable wall on boundary = 10m plus 30% remainder lot length Note: images are indicative only **Knox Residential Design Guidelines** 22



Indicative Lot Layout: Plan View

Maximise space to retain existing and plant new canopy trees. Provide large and useable areas of private open space that maximise solar access. Include canopy trees in front and Design dwellings to include pitched, hipped or gabled roof forms. Set the carport/garage back from the dwelling façade. Carports are preferred over garages to retain an 'open' character. Minimise the dwelling and carport/garage footprint and other hard surfaces such as driveways, paths and paving. Provide open front gardens with no, low or transparent front fencing. Include areas for landscaping along driveways to soften their appearance from the street.

Housing Type Guidelines:

Include accessible design features (e.g. a clear path

from the street to the front door, wide and sheltered step-free entrance). For more information on how to

Guidelines, 2010 (www.livablehousingaustralia.org.au)

design for universal access, refer to the Federal Government's supported *Livable Housing Design*

Detached Dwellings (more than: 300sqm)

Indicative Lot Layout: Perspective View

Minimise the impact of the dwelling on neighbours by:

- Building a low scale dwelling that sits below the tree canopy.
- Providing adequate setbacks from neighbouring properties.

Include Water Sensitive Urban Design (WSUD) features (e.g. rain gardens) as part of the landscaping.

Include sustainable design features (e.g. wide eaves, recycled and sustainably-sourced building materials, double glazed windows). Applications for residential developments of this typology should address the Environmentally Sustainable Development Policy (Clause 22.04 of the Knox Planning Scheme).

For further information, please refer to: Knox Planning Scheme Clause 22.04: planningschemes.dpcd.vic.gov.au/schemes/ knox/ordinance/22_lpp04_knox.pdf

and Knox Sustainable Design Guidance: knox.vic.gov.au/Page/Page.aspx?Page_ld=1746

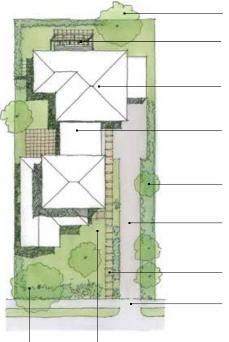
Knox Residential Design Guidelines

24

Design buildings to be nestled

and tucked into the landscape.

Indicative Lot Lavout: Plan View



Design dwelling entries to be visible from the street.

Provide canopy trees in

front and rear gardens.

Maximise space to retain existing and plant new canopy trees.

Provide large and useable areas of private open space that maximise solar access for both dwellings.

Design dwellings to include pitched, hipped or gabled roof forms.

Hide carports and garages from street view. If garages are provided, they should share walls for efficiency. Carports are preferred over garages to retain an 'open' character.

Include areas for landscaping along driveways to soften their appearance from the street.

Minimise the dwelling and carport/garage footprint and other hard surfaces such as driveways, paths and paving.

Provide open front gardens with no, low or transparent front fencing.

Provide a single crossover for driveways.

Dual Occupancy

Housing Type Guidelines:

Indicative Lot Layout: Perspective View

Significantly set back the first floor level from the ground floor level.

> Minimise the impact of the dwelling on neighbours by:

- · Building a low scale dwelling that sits below the tree canopy.
- · Providing adequate setbacks from neighbouring properties

Design buildings to be nestled and tucked into the landscape. Include Water Sensitive Urban Design (WSUD) features (e.g. rain gardens) as part of the landscaping.

Include sustainable design features (e.g. wide eaves, recycled and sustainably-sourced building materials,

double glazed windows). Applications for residential

(Clause 22.04 of the Knox Planning Scheme) including

a Sustainable Design Assessment (SDA), which is

required for developments of 3 or more dwellings.

An SDA demonstrates how a development includes

as energy use and peak energy demand, water use,

stormwater and waste management, transport and

planningschemes.dpcd.vic.gov.au/schemes/knox/

knox.vic.gov.au/Page/Page.aspx?Page_Id=1746

responsible use of building materials.

For further information, please refer to:

Knox Planning Scheme Clause 22.04:

Knox Sustainable Design Guidance:

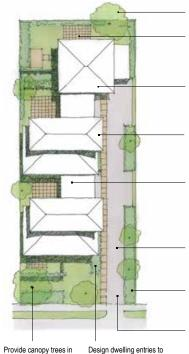
ordinance/22 lpp04 knox.pdf

sustainable design features to respond to issues such

developments of this typology must address the Environmentally Sustainable Development Policy

> Include accessible design features (e.g. a clear path from the street to the front door, wide and sheltered step-free entrance, wide hallways & doorways). For more information on how to design for universal access, refer to the Federal Government's supported Livable Housing Design Guidelines, 2010 (www.livablehousingaustralia.org.au)

Indicative Lot Lavout: Plan View



be visible from the street.

Maximise space to retain existing and plant new canopy trees.

Provide large and useable areas of private open space that maximise solar access.

Provide a range of dwelling sizes (number of bedrooms).

Provide balconies and ground level windows overlooking the street, driveways and/or any adjoining public open space to maximise passive surveillance.

Hide carports and garages from street view. If garages are provided, they should share walls for efficiency. Carports are preferred over garages to retain an 'open' character.

Minimise the dwelling and carport/garage footprint and other hard surfaces such as driveways, paths and paving.

Include areas for landscaping along driveways to soften their appearance from the street.

Provide a single crossover for driveways.

Housing Type Guidelines:

Villa Units

Indicative Lot Lavout: Perspective View

Minimise the impact of the dwelling on neighbours by:

 Building a low scale dwelling that sits below the tree canopy.

· Providing adequate setbacks from neighbouring properties.

Building carports instead of garages.

Provide at least one dwelling with a bedroom at the ground floor level.

Include Water Sensitive Urban Design (WSUD) features (e.g. rain gardens) as part of the landscaping.

Include sustainable design features (e.g. wide eaves, recycled and sustainably-sourced building materials, double glazed windows). Applications for residential developments of this typology must address the Environmentally Sustainable Development Policy (Clause 22.04 of the Knox Planning Scheme) including a Sustainable Design Assessment (SDA), which is required for developments of 3 or more dwellings. An SDA demonstrates how a development includes sustainable design features to respond to issues such as energy use and peak energy demand, water use, stormwater and waste management, transport and responsible use of building materials.

For further information, please refer to: Knox Planning Scheme Clause 22.04: planningschemes.dpcd.vic.gov.au/schemes/knox/ordinance/22_lpp04_knox.pdf

and Knox Sustainable Design Guidance: knox.vic.gov.au/Page/Page.aspx?Page_Id=1746

Include accessible design features (e.g. a clear path from the street to the front door, wide and sheltered step-free entrance, wide hallways & doorways). For more information on how to design for universal access, refer to the Federal Government's supported Livable Housing Design Guidelines, 2010 (www.livablehousingaustralia.org.au)

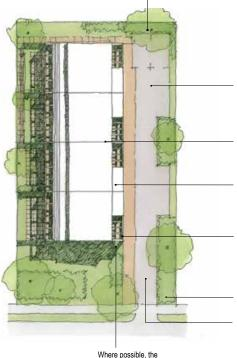
Significantly set back first and second levels from the ground floor.



front and rear gardens.

Ensure the rear dwelling is single storey.

Indicative Lot Layout: Plan View



Maximise space to retain existing and plant new canopy trees.

Minimise the dwelling and carport/garage footprint and other hard surfaces such as driveways, paths and paving.

Share central walls to minimise space requirements and allow greater space for canopy trees.

Hide carports and garages from street view. If garages are provided, they should share walls for efficiency

Provide wide upper floor balconies fronting the street, driveways and/or any adjoining public open space. Maintain open front

gardens with no, low or transparent front fencing. Provide a single crossover

for driveways.

Where possible, the entries of all dwellings should be visible from the

Housing Type Guidelines:

Town Houses

Indicative Lot Layout: Perspective View

Minimise the impact of the dwelling on neighbours by:

- Providing adequate setbacks from neighbouring properties.
- Building carports instead of garages.
- · Avoiding large blank walls and facades.
- Providing correctly angled and minimal screening to enable distant views while protecting privacy of neighbours.

Consider including green roofs and walls to improve sustainability and help cool the building

Provide a habitable room at ground floor to provide passive surveillance.

Include Water Sensitive Urban Design (WSUD) features (e.g. rain gardens) as part of the landscaping.

Include sustainable design features (e.g. wide eaves, recycled and sustainably-sourced building materials, double glazed windows). Applications for residential developments of this typology must address the Environmentally Sustainable Development Policy (Clause 22.04 of the Knox Planning Scheme) including a Sustainable Design Assessment (SDA), which is required for developments of 3 or more dwellings. An SDA demonstrates how a development includes sustainable design features to respond to issues such as energy use and peak energy demand, water use, stormwater and waste management, transport and responsible use of building materials.

For further information, please refer to: Knox Planning Scheme Clause 22.04: planningschemes.dpcd.vic.qov.au/schemes/knox/ordinance/22 lpp04 knox.pdf

and Knox Sustainable Design Guidance: knox.vic.gov.au/Page/Page.aspx?Page_Id=1746

Knox Residential Design Guidelines 27

Provide a mix of dwelling sizes (number of

bedrooms).

Include sustainable design features (e.g. wide eaves, recycled and sustainably-sourced building materials, double

glazed windows). A Sustainable Design Assessment (SDA)

is required for developments of 3 or more dwellings. An SDA

and peak energy demand, water use, stormwater and waste

demonstrates how a development includes sustainable

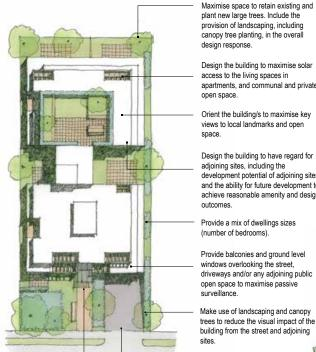
design features to respond to issues such as energy use

management, transport and responsible use of building

materials. For more information, see Council's website:

www.knox.vic.gov.au.

Indicative Lot Lavout: Plan View



plant new large trees. Include the provision of landscaping, including canopy tree planting, in the overall design response. Design the building to maximise solar

access to the living spaces in apartments, and communal and private

Orient the building/s to maximise key views to local landmarks and open

Design the building to have regard for adjoining sites, including the development potential of adjoining sites and the ability for future development to achieve reasonable amenity and design outcomes.

Provide a mix of dwellings sizes (number of bedrooms).

Provide balconies and ground level windows overlooking the street, driveways and/or any adjoining public open space to maximise passive surveillance.

Make use of landscaping and canopy trees to reduce the visual impact of the building from the street and adjoining

Provide pedestrian entries that directly front the street; are visible and easily identifiable from streets and other public areas; provide shelter, and a sense of personal address.

Design buildings along main road corridors to emphasise views to the Dandenong Ranges, provide opportunities for passive surveillance to the road frontage and incorporate landscaping that will contribute to the "bush boulevard" character.

Housing Type Guidelines:

Apartments

Include sustainable design features (e.g. wide eaves, recycled and sustainablysourced building materials, double glazed windows). Applications for residential developments of this typology must address the Environmentally Sustainable Development Policy (Clause 22.04 of the Knox Planning Scheme) including a Sustainable Design Assessment (SDA), which is required for developments of 3 or more dwellings. An SDA demonstrates how a development includes sustainable design features to respond to issues such as energy use and peak energy demand, water use, stormwater and waste management, transport and responsible use of building materials.

For further information, please refer to: Knox Planning Scheme Clause 22.04: planningschemes.dpcd.vic.gov.au/schemes/knox/ordinance/22 lpp04 knox.pdf

Knox Sustainable Design Guidance:

knox.vic.gov.au/Page/Page.aspx?Page Id=1746 the building. Provide correctly angled and minimal screening to enable distant views, while

protecting privacy of neighbours.

Integrate the following elements into the design of the building and façade: security grills/screens; ramps; car park entry doors; shading and screening structures; drain pipes; air conditioning units: lift over-runs: plant and communication equipment; and other building services. Minimise the visibility of site services and car parking areas from the street and adjoining sites.

Consider including green roofs and walls

Indicative Lot Layout: Perspective View

to improve sustainability and help cool

Design buildings adjacent to public spaces and creek corridors to interact with those public areas.

Include accessible design features that respond to the changing needs of its occupants over time (e.g. a clear path from the street to the front door, wide and sheltered step-free entrance, wide hallways, doorways and dwelling entrances). For more information on how Design street facades with an to design for universal access, refer to appropriate scale, rhythm and the Federal Government's supported proportion, which respond to the Livable Housing Design Guidelines, 2010 (www.livablehousingaustralia.org.au)

Knox Residential Design Guidelines

building's site context.

2019-11-11 - Strategic Planning Committee	Attachment 4.3.1



Wantirna South, VIC 3152 knox.vic.gov.au

9298 8000

f knoxcouncil

Interpreter 131 450

133 677



Knox, the Wurundjeri and Bunurong people of the Kulin Nation.

The Knox Residential Design Guidelines 2015 have been revised and a series of changes have been implemented. These changes do not alter the intent of the Guidelines, rather update the document to ensure it is consistent with the current Visual Identity of Knox, the Knox Planning Scheme, and the Knox Housing Strategy 2015. These changes were made to update terminology, provide greater clarity, and reflect changes to the planning scheme that have occurred since the Guidelines were adopted in 2015.

Page Number(s)	Description of Change	
1	Added a page of contents.	
2	Updated community feedback quotes.	
4, 8, 12, 16, 20	Added the Ferntree Gully (FTG) and Upper Ferntree Gully (UFTG) Activity Centre boundaries to all maps throughout the document (pages 4, 8, 12, 16 & 20).	
	Added text referencing the FTG and UFTG approved structure plans (page 4 only).	
	Re-worded the main bodies of text for greater clarity (page 4 only).	
6	Removed area type colours from within Activity Centre boundaries (on all maps). Area types do not apply to areas subject to a Design and Development Overlay, as per the Knox Planning Scheme.	
	Updated the legend for the map.	
9, 13, 17, 21	Updated terminology of requirements on pages 9, 13, 17 & 21 as a result of internal consultation between the statutory and strategic planning teams, and to reflect changes to the Knox Planning Scheme.	
10, 14	Updated terminology within the text on pages 10 & 14 to remain	
	consistent with and reflect changes to the Knox Planning Scheme.	
11	Re-worded the bottom-left bubble for greater clarity.	
24	Updated the title for greater clarity.	

4.4 2019-20 Councillor Committee Appointments

SUMMARY: Senior Administration Officer, Joanne Ellis

At the Statutory Meeting of Council on 30 October 2019, Council resolved to defer consideration of the item 'Appointments to Committees 2019-20' to the 11 November 2019 Strategic Planning Committee, with all current Councillor appointments remaining in place until that time.

RECOMMENDATION

That Council determine appointments to the Council and external Committees for the 2019-20 period effective from 11 November 2019, as provided in Attachment 1 of this report.

1. INTRODUCTION

At the Statutory Meeting of Council on 30 October 2019, Council resolved to:

- 1. Refer consideration of the Appointments to Committees 2019/20 to the next Strategic Planning Committee Meeting.
- 2. That all current appointments to Committees continue until such time as Council or the Strategic Planning Committee resolves otherwise.

2. DISCUSSION

Councillors are appointed annually to a variety of Specific Purpose Committees, Strategic Projects Committees, Working Groups, Life Stages Groups, Sustainable Development Groups, Inclusive Active and Creative Communities Groups, Grants Evaluation Group and External Committees, as outlined in Attachment 1:

- Audit Committee
- CEO Performance Evaluation Committee
- Australia Day Awards Committee
- ICT Governance Committee
- Knox Central Advisory Committee
- Knox Regional Sports Working Group
- Knox Hockey Working Group
- Early Years Committee
- Youth Committee
- Active Ageing Committee
- Environment Committee
- Community Safety, Health and Wellbeing Committee
- City Futures Committee
- Disability Committee
- Multicultural Committee
- Arts and Culture Committee
- Recreation and Leisure Committee
- Community Development Fund

- Leisure Minor Capital Works Grant
- Eastern Affordable Housing Alliance
- Eastern Alliance for Greenhouse Action
- Eastern Region Group of Councils
- Eastern Regional Libraries Corporation Board
- Eastern Transport Coalition
- Knox Interfaith Network
- Metropolitan Waste Management Group
- Municipal Association of Victoria
- MAV Environment Committee
- Victorian Local Government Association

3. CONSULTATION

Nil.

4. ENVIRONMENTAL/AMENITY ISSUES

Nil

5. FINANCIAL & ECONOMIC IMPLICATIONS

Nil

6. SOCIAL IMPLICATIONS

Having Councillors on a range of internal and external committees facilitates a broader understanding and engagement of social needs and issues within our community.

7. RELEVANCE TO KNOX COMMUNITY AND COUNCIL PLAN 2017-2021

Goal 8 - We have confidence in decision making

Strategy 8.1 - Build, strengthen and promote good governance practices across government and community organisations

8. CONFLICT OF INTEREST

Under section 80c of the Local Government Act 1989 officers providing advice to Council must disclose any interests, including the type of interest.

Author – Senior Administration Officer, Joanne Ellis - In providing this advice as the Author, I have no disclosable interests in this report.

Officer Responsible – Acting Director Corporate Services, Phil McQue - In providing this advice as the Officer Responsible, I have no disclosable interests in this report.

9. CONCLUSION

It is recommended that Council consider appointments to the various Council and external Committees for the 2019/20 period, effective from 11 November 2019.

10. CONFIDENTIALITY

There are no items of a confidential nature in this report.

Report Prepared By: Governance Officer, Joanne Ellis

Report Authorised By: Acting Director Corporate Services, Phil McQue

Attachments

1. Attachment 1 - Appointment of Committees 2019-20 [4.4.1 - 4 pages]

RESOLUTION

MOVED: Councillor Seymour

SECONDED: Councillor Gill

That the Committee determine appointments to the Council and external Committees for the 2019-20 period (with the exception of the Eastern Regional Libraries Corporation Board) to be those set out in Attachment 1 to the Minutes, effective from 11 November 2019, as provided in Attachment 1 of this report.

CARRIED

The Mayor invited nominations for the two positions on the Eastern Regional Libraries Corporation Board for 2019-20

NOMINEES: Cr Mortimore and Cr Gill

NOMINATOR: Cr Keogh SECONDED: Cr Holland

NOMINEES: Cr Lockwood and Cr Mortimore

NOMINATOR: Cr Pearce SECONDED: Cr Holland

The Mayor put the nominations to a vote.

The Mayor declared Cr Lockwood and Cr Mortimore appointed as representatives on the Eastern Regional Libraries Corporation Board for 2019-20 and Cr Gill appointed as a substitute.

2019-20 Councillor Committee Appointments

Specific Purpose Committees		
Committee	Purpose	2019/20 Appointments
Audit Committee	To assist the Councillors and Council's management in fulfilling their responsibilities in	Cr Pearce
	relation to accounting and reporting practices, management of risk, maintenance of internal	Cr Holland
	controls, operation of good governance practices and facilitation of sound organisational	Cr Seymour
	ethics.	
CEO Performance	Undertakes the quarterly and annual review of the CEO's performance against pre-	All Councillors
Evaluation Committee	determined assessment criteria.	
Australia Day Awards	To consider nominations and select annual award recipients for the Knox Local Australia Day	Cr Gill
Committee	Awards program.	Cr Keogh
		Cr Lockwood
		Cr Seymour (ex-officio)
ICT Governance	The Committee's purpose is to evaluate, recommend and monitor IT – enabled projects	Cr Seymour (in capacity as Mayor)
Committee	regarding future investment in changed or new IT capability in accordance with AS/NZS	Cr Pearce
	8016:2013 (Governance of IT-enabled Projects).	Cr Lockwood (sub)

Strategic Projects Committees														
Committee	Purpose	2019/20 Appointments												
Knox Central Advisory	To advise Council on the development and realisation of its vision for the Knox Central Precinct.	Cr Seymour (in capacity as												
Committee		Mayor)												
		Cr Pearce												
		Cr Lockwood												
		Cr Holland												
		Cr Timmers-Leitch												

Working Groups														
Committee	Purpose	2019/20 Appointments												
Knox Regional Sports	To inform and advise on future planning of the Knox Regional Sports Park (KRSP) and to	Cr Gill												
Working Group	provide a forum for the discussion of matters pertaining to the operations of activities at	Cr Cooper												
	KRSP.													
Knox Hockey Working	To oversee the management of the hockey facility located at The Knox School.	Cr Timmers-Leitch												
Group														

Life Stages Group		
Committee	Purpose	2019/20 Appointments
Early Years	To provide advice to Council on the implementation of the Key Life Stages Plan 2017-2021 and	Cr Cooper
Committee	emerging issues affecting families and young children within the Knox municipality.	Cr Gill
Youth Committee	To assist Council with its community engagement processes and provide valuable information	Cr Keogh
	to support the decision making of Council. The establishment of the YAC supports Council's	Cr Timmers-Leitch
	commitment to engage with its community on issues that affect the lives and wellbeing of its	
	young people.	
Active Ageing	To enable stakeholder engagement that provides input and guidance from older people and	Cr Seymour
Committee	other key stakeholders, to support quality decision making of Council and in turn the	Cr Mortimore
	achievements of Council's goals and objectives under the Community and Council Plan.	

Sustainable Development Group												
Committee	Purpose	2019/20 Appointments										
Environment	To inform and advise Council of environmental and sustainability related issues and Council's	Cr Mortimore										
Committee	role in improving the natural and built environment.	Cr Gill										
Community Safety,	To support the implementation, monitoring and review of the Community and Council Plan	Cr Mortimore										
Health and Wellbeing	2017-2020 with a specific focus on community safety, health and wellbeing issues,	Cr Holland										
Committee	opportunities and outcomes.	Cr Seymour (ex-officio)										
City Futures	To advise Council on issues related to attracting investment, jobs creation and prosperity of the	Cr Pearce										
Committee	local economy that will result in positive social outcomes for the local community, consistent	Cr Lockwood										
	with Council's Vision 2035 and in line with the Community and Council Plan 2017-2021.											

Inclusive, Active and Creative Communities Group													
Committee	Purpose	2019/20 Appointments											
Disability Committee	To promote disability awareness within Council and the wider Knox community and assist	Cr Seymour											
	Council in the development of policy and action planning about issues of access and inclusion.	Cr Mortimore (sub)											
Multicultural	To provide Council with advice on multicultural issues and the promotion of greater	Cr Lockwood											
Committee	awareness and understanding in the local community of cultural diversity in Knox.	Cr Timmers-Leitch											
Arts and Culture	To provide Council with advice on issues relating to the advancement of arts and culture in	Cr Lockwood											
Committee	Knox.	Cr Timmers-Leitch											
		Cr Mortimore											
Recreation and	To act in an advisory capacity to Council regarding sporting, recreation and leisure issues	Cr Holland											
Leisure Committee	affecting the City.	Cr Keogh											
		Cr Timmers-Leitch											

Grants Evaluation Group													
Committee	Committee Purpose												
Community	To annually assess applications for Council's Community Development Fund grants and	Cr Seymour											
Development Fund	make recommendations to Council regarding the allocation of the grants budget in	Cr Keogh											
	accordance with Council's Community Development Fund Policy.	Cr Timmers-Leitch											
Leisure Minor Capital	To annually assess applications for the Leisure Minor Capital Works Grant Scheme and to	Cr Holland											
Works Grant	make recommendations to Council regarding the allocation of the grants budget.	Cr Keogh											
		Cr Timmers-Leitch											

External Committees		
Committee	Purpose	2019/20 Appointments
Eastern Affordable	To represent the affordable housing needs and priorities of the region and advocate	Cr Lockwood
Housing Alliance	for improvements in housing affordability that have region-wide benefits.	
Eastern Alliance for	A collaboration of seven Councils in Melbourne's east working together on regional	Cr Mortimore
Greenhouse Action	programs that reduce greenhouse gas emissions and facilitate regional adaptation.	
Eastern Region Group	To influence policy matters on a range of issues including planning, service funding, transport,	Cr Seymour
of Councils	infrastructure, affordable housing and climate change.	Cr Timmers-Leitch
Eastern Regional	A regional corporation comprising two representatives from each of the three member	
Libraries Corporation	municipalities- Knox, Maroondah and Yarra Ranges – which oversees the management and	
Board	direction of the Eastern Regional Libraries Corporation.	
Eastern Transport	To advocate for sustainable and integrated transport services in the Eastern region of	Cr Mortimore
Coalition	Melbourne with a focus on the travel needs of the community and reduce the level of car	
	dependency.	
Knox Interfaith	To provide a forum for participation across religious and cultural boundaries, the celebration	Cr Holland
Network	of diversity, acceptance and sharing of culture.	Cr Lockwood
Metropolitan Waste	Provides coordinated waste planning and management across metropolitan Melbourne.	Cr Mortimore
Management Group		
Municipal Association	This is a Victoria-wide group which is the peak association representing Victorian Councils.	Cr Mortimore
of Victoria		Cr Lockwood (sub)
MAV Environment	To advise the MAV staff and Board of Management on environmental issues impacting	Cr Mortimore
Committee	on the Victorian Local Government sector and to assist the MAV to carry forward key	
	environmental policies.	
Victorian Local	The VLGA is a peak association for Victorian Councils that advocates for social change and	Nil
Government	empowers local governments by strengthening their capacity to engage with their	
Association	communities.	

5 Motions for Which Notice has Previously Been Given

5.1 Notice of Motion 99

That Councillors invite experts Andrew Peters and Michelle Isles to explain the importance of Treaty for Victoria and its process at the 9 December 2019 Strategic Planning Committee Meeting.

RESOLUTION

MOVED: Councillor Gill

SECONDED: Councillor Timmers-Leitch

That Councillors invite experts Andrew Peters and Michelle Isles to explain the importance of Treaty for Victoria and its process at the 9 December 2019 Strategic Planning Committee Meeting.

CARRIED

A Division was called by Councillor Keogh

For the motion: Councillor Keogh, Councillor Seymour, Councillor Gill, Councillor Lockwood,

Councillor Mortimore, Councillor Timmers-Leitch

Against the motion: Nil

Abstention: Councillor Holland and Councillor Pearce

CARRIED 6:0

Councillor Holland retired from the chamber at 7:41 pm after the vote on item 5.1

Nil.

- 7 Urgent Business
- 7.1 Urgent Business

7.2 Call Up Items

8 Confidential Items

PROCEDURAL MOTION

CLOSURE OF MEETING

MOVED: Councillor Pearce SECONDED: Councillor Lockwood

That Council resolve to close the meeting in accordance with Section 89(2)(e) of the Local Government Act 1989 in order to consider Item 8.1 Knox Central Library because its relates to proposed developments.

CARRIED

THE MEETING WAS CLOSED TO THE PUBLIC AT 7:42 pm

8.1 - Knox Central Library

This item was resolved in camera

MOVED: Councillor Pearce SECONDED: Councillor Lockwood

That the meeting reopen to the public

CARRIED

THE MEETING WAS REOPENED TO THE PUBLIC AT 8:08 pm

The Mayor acknowledged Remembrance Day and invited all those in attendance to observe a minute's silence to remember all those people who have died and served in wars to protect our nation.

MEETING CLOSED AT 8.11pm

Minutes of Meeting confirmed at the Strategic Planning Committee Meeting held on Monday, 9 December 2019

		•	•								,				•	•			•	•		•		•		•		•		•	•	•	•		•		•		•		•	,	•				 •
_	ł	١	i	ć)	i	i	ľ	_	ı	ľ	כ)	(=		ı	r	•	,	•	(_))	I	r	٦	1																		