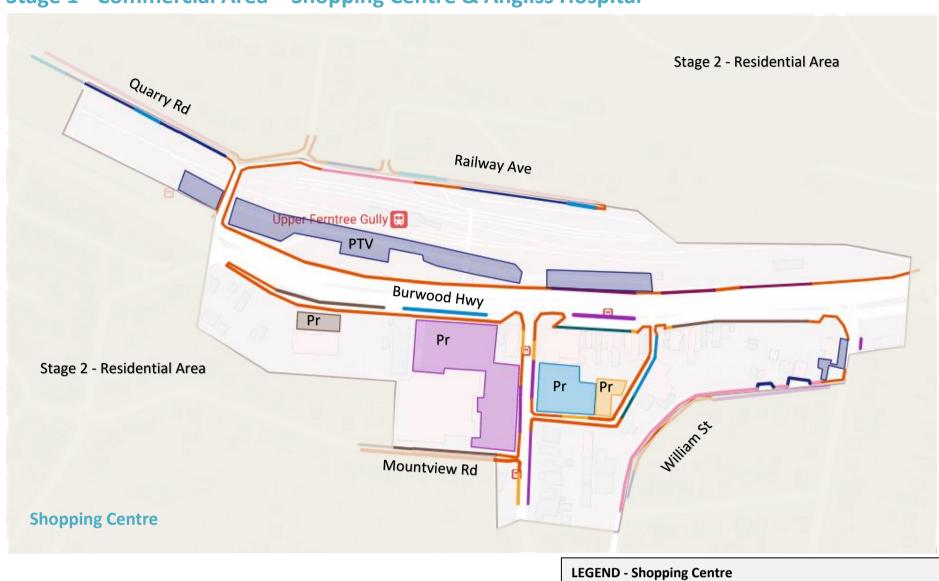
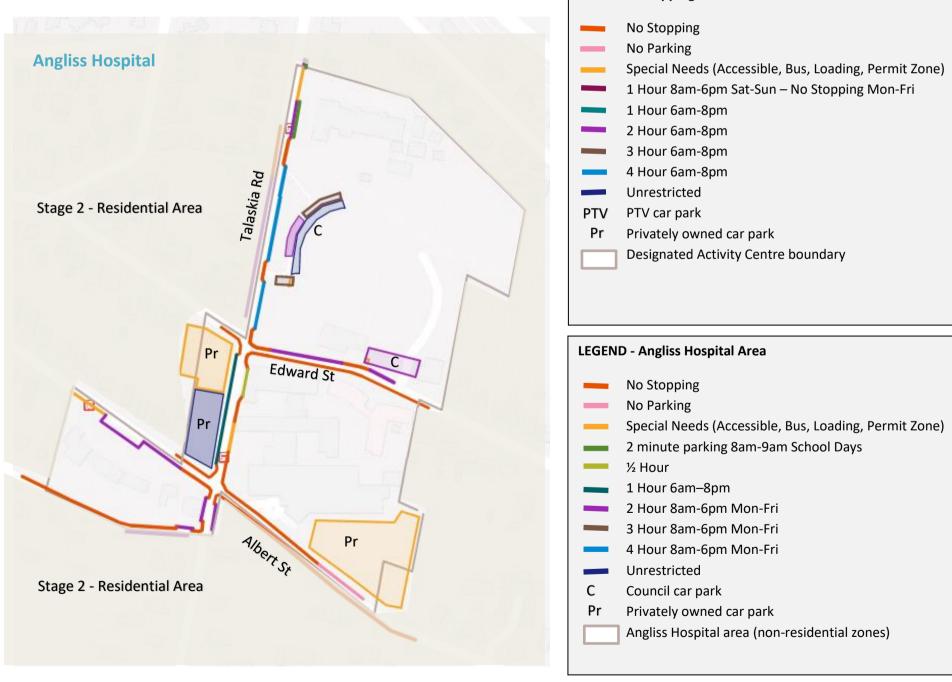
Upper Ferntree Gully Parking Management Plan

Stage 1 - Commercial Area - Shopping Centre & Angliss Hospital

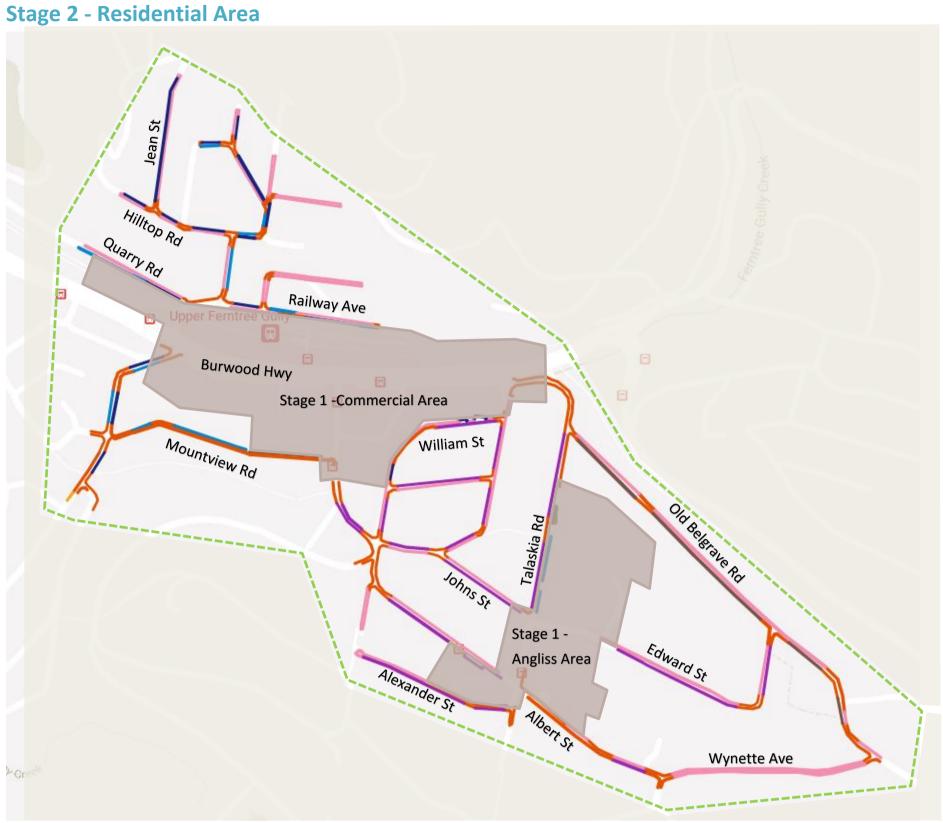


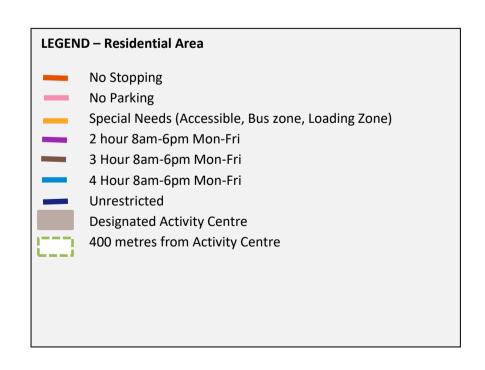


Stage 1 - Implementation for Commercial Area

Plan endorsed	Council to endorse Parking Management Plan
Inform	Businesses and residents in Stage 1 - Commercial area
Implement	• Install/update restrictions for Stage 1 as shown on the plan

Upper Ferntree Gully Parking Management Plan







Upper Ferntree Gully Parking Management Plan

Proposed Timeline

The following timeline collates the actions identified as part of the investigation and consultation process for the development of the Upper Ferntree Gully Parking Management Plan and indicates the approximate time frames for the projects

Action involving changes to parking restrictions on public roads can be managed by Council and completed within a 3 month period while actions involving advocacy are generally outside Council's jurisdiction.

Council to endorse Parking Managment Plan

May 2019

June - August 2019

- Implement parking restrictions in the Commercial Area
- Consult and implement parking restrictions in Railway Avenue, Lyones Parade (Railway Avenue to Bend), Hilltop Avenue (Burwood Highway to Musk Grove) and Quarry Road (Hilltop Avenue to #24)
- Ensure existing signage is compliant

July 2019-June 2020

 Investigate opportunities for community education campaign on parking road rules with Council's Communication team

Ongoing Advocacy

- Advocate for improved public transport
- Advocate and support State Government to provide more commuter parking
- Advocate for a review of the hospital staff parking to encourage full use of the private carpark
- Advocate for a review of the private carparks within the shopping centre

Ongoing

- Implement parking restrictions in residential area as requested or needed
- Support Parking Compliance Strategy and greater enforcement of parking restrictions